Umatilla County

Department of Land Use Planning



DIRECTOR ROBERT WALDHER

AGENDA

LAND USE PLANNING. ZONING AND PERMITTING **Umatilla County Planning Commission Public Hearing** Thursday, June 23, 2022, 6:30PM

CODE **ENFORCEMENT** VIRTUAL HEARING: To participate in the hearing please submit comments before 4PM on June 23rd to planning@umatillacounty.gov or contact the Planning Department at 541-278-6252.

SOLID WASTE COMMITTEE

Planning Commission

Sam Tucker

Planning Staff

Bob Waldher, Director

SMOKE

Suni Danforth, Chair Cindy Timmons Don Wysocki, Vice-Chair John Standley Tammie Williams Tami Green

Carol Johnson, Senior Planner

MANAGEMENT

Jodi Hinsley

Megan Davchevski, Planner/Transit Coordinator

GIS AND MAPPING **Emery Gentry**

Tamara Ross, Planner II/ GIS

RURAL

Gina Miller, Code Enforcement Coordinator Tierney Cimmiyotti, Administrative Assistant

ADDRESSING

1. Call to Order

LIAISON. NATURAL **RESOURCES & ENVIRONMENT**

2. **New Hearing**

> TYPE I LAND DIVISION, ROYER RANCHETTES SUBDIVISION #S-061-22 & VARIANCE #V-360-20: HOOT ROYER, APPLICANT/ HSG-D, LLC, OWNER. The applicant requests approval to subdivide the property located on Assessor's Map 4N 28 17C, Tax Lots 1900 and 200. The applicant's proposed subdivision will create six (6) lots of at least 4 acres in size. In addition, the applicant requests a variance to the county road standard. The Land Use standards applicable to the applicants' request are found in Umatilla County Development Code 152.665, Type I Land Divisions and 152.625-630, Variances.

3. **New Hearing**

LAND USE DECISION REQUEST, VERIFICATION OF NON-CONFORMING USE #LUD-285-22: VINCENT VAZZA & JANICE LOHMAN, APPLICANTS/ OWNERS. The applicants are requesting verification of non-conforming use approval to continue the use of the subject property as an apiary with accessory beekeeping equipment repair and an equipment/ automotive repair business. The Land Use standards applicable to the applicants' request are found in Umatilla County Development Code 152.600, Verification of Non-Conforming Use.

- 4. **Minutes Approval**; May 26, 2022 Hearing
- 5. **Other Business**
- 6. Adjournment

216 SE 4th Street, Pendleton, OR 97801 • Ph: 541-278-6252 • Fax: 541-278-5480

Website: https://umatillacounty.net/departments/planning • Email: planning@umatillacounty.gov

Umatilla County

Department of Land Use Planning



DIRECTOR ROBERT WALDHER **MEMO**

DATE:

LAND USE PLANNING, ZONING AND PERMITTING TO: Umatilla County Planning Commission FROM: Tamara Ross, Planner II/GIS

Tamara Ross, Planner II/GIS June 16, 2022

CODE RE: ENFORCEMENT

June 23, 2022 Planning Commission Hearing Subdivision #S-061-22, Variance #V-360-22

Map 4N 28 17C, Tax Lot #1900, Account #121253 and Map 4N 28 17C, Tax Lot #200, Account #22099

SOLID WASTE COMMITTEE

MANAGEMENT CC:

CC: Robert Waldher, Planning Director

GIS AND MAPPING

RURAL ADDRESSING

LIAISON, NATURAL RESOURCES & ENVIRONMENT

PUBLIC TRANSIT

Request

There are two requests associated with this application. The applicant's first request is to create a new rural residential subdivision. The applicant's second request is for a variance providing relief from the County's road development standard.

Proposed Subdivision: The proposed subdivision establishes six lots, which is the maximum amount of lots that could be developed on the subject tract per the four-acre minimum parcel size allowed by the zone. Proposed Lot 1 is currently developed with a manufactured home and the remaining five are undeveloped. (See the applicant's tentative plan map for lot configuration, plan details and proposed access.)

Proposed Variance: The applicant proposes to dedicate a new road through the subdivision by extending Horizon Lane and connecting to Southwest 'I' Avenue to provide access to Agnew Road. The substandard width of Southwest 'I' Avenue is outside the boundaries and ownership of the proposed Royer Ranchettes subdivision, and it is considered pre-existing and non-conforming to the current road standard. Under the current development code, easements serving more than four properties are typically established at 60-feet wide. Therefore, the applicant is requesting relief to the access easement width requirement through a variance request to reduce, or vary, the County Subdivision "S-1" 60-foot easement width standard.

Location

The property is located north of Westland Road and east of Agnew Road, about one-mile west of Hermiston City Limits.

Standards

The Land Use standards applicable to the applicants' request are found in Umatilla County Development Code 152.665, Type I Land Divisions and 152.625-630, Variances.

Website: www.umatillacounty.gov/planning • Email: planning@umatillacounty.gov

Memo

Planning Commission Hearing – June 16, 2022

Notice

Notice of the applicant's request and the public hearing was mailed on June 3, 2022 to the owners of properties located within 250-feet of the perimeter of Tax Lots #1900 and #200. Notice was also published in the *East Oregonian* on June 11, 2022 notifying the public of the applicants request before the Planning Commission on June 23, 2022.

Conclusion

The proposed Conditions of Approval address road improvement and access standards (including road naming and Irrevocable Consent Agreements) as well as survey and recording requirements, with final approval accomplished through the recording of the final subdivision plat.

Decision

The decision made by the Planning Commission is final unless timely appealed to the County Board of Commissioners.

UMATILLA COUNTY PRELIMINARY FINDINGS & CONCLUSIONS POVED DANCHETTES

ROYER RANCHETTES SUBDIVISION #S-061-22, VARIANCE #V-360-22

Map 4N 28 17C, Tax Lot #1900, Account #121253 and Map 4N 28 17C, Tax Lot #200, Account #22099

	Staff Memo to Planning Commission	Pages 1-2
2.	Vicinity and Notice Map	Page 5
3.	Preliminary Subdivision Replat Survey	Page 7
١.	Staff Report & Preliminary Findings	Pages 8-16

PAGE INTENTIONALLY LEFT BLANK

APPLICANT: HOOT ROYER

4N2817C0

4N2817C0

4N2817C0

2100

THOMAS BERT

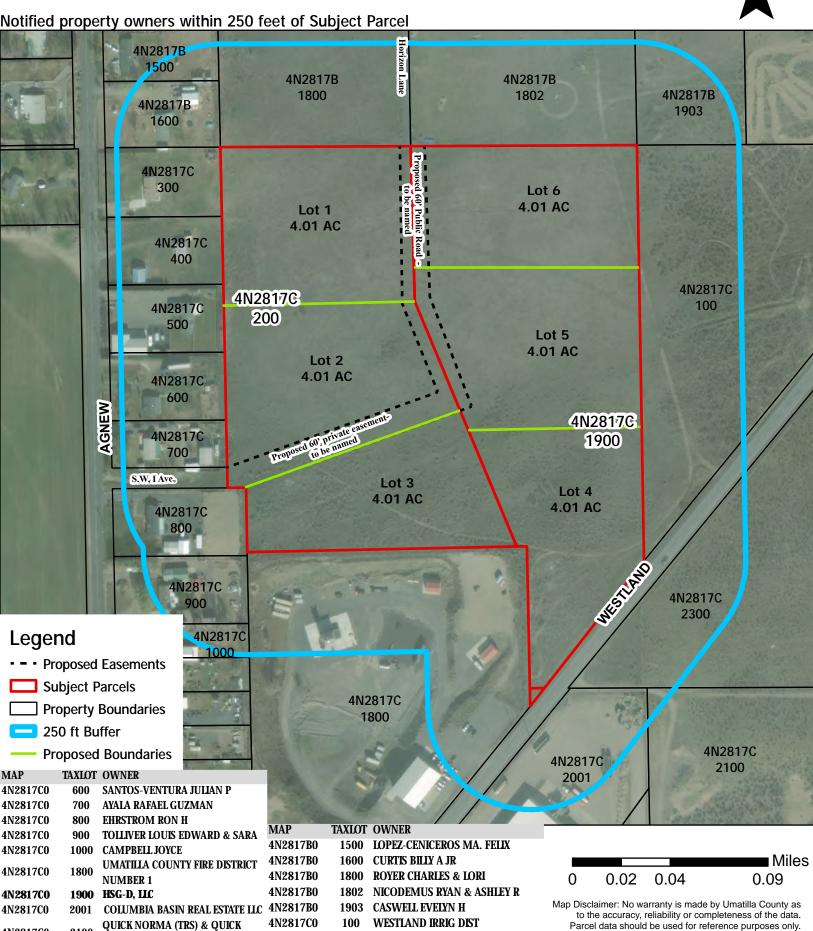
2300 QUICK NORMA L

HSG-D, LLC

OWNER: HSG-D LLC S-061-22

MAP: 4N 28 17C TAX LOT: 200 & 1900





4N2817C0

4N2817C0

4N2817C0

300

400

500

CARDENAS EDGAR I RODRIGUEZ

GREEN HERMANN T & BETSY B

HARRIS EDWARD L & LUCY D

to the accuracy, reliability or completeness of the data. Parcel data should be used for reference purposes only. Created by T. Ross, Umatilla County Planning Department Date: 6/1/2022 PAGE INTENTIONALLY LEFT BLANK

UNDERGROUND PIPELINE NOTE ACCORDING TO THE OWNER/AGENT, AN UNDERGROUND IRRIGATION PIPELINE EXISTS ON THIS PROPERTY AND RUNS APPROXIMATELY EAST-WEST. THIS PIPELINE IS BELIEVED TO BE UNRECORDED AS A TITLE SEARCH DID NOT RETURN ANY RECORDED EASEMENTS OVER THIS PROPERTY. TENTATIVE PLAN - ROYER RANCHETTES LOCATED IN THE SW1/4 OF SECTION 17 HORIZON TOWNSHIP 4 NORTH, RANGE 28 EAST, WILLAMETTE MERIDIAN, 5/8" REBAR W/YPC LS951-(S 89°44'01" W 409.53') UMATILLA COUNTY, OR INITIAL POINT -14-126-B (S 89°45'01" W 490.10') _S 89°44'28" W 409.38'-N 89°44'09" E 490.33' 5/8" REBAR 60' WIDE W/YPC LS951_ SURVEY NARRATIVE INGRESS-EGRESS 11-137-B SEE NARRATIVE & UTILITY EASEMENT THIS SUBDIVISION PLAT HAS BEEN PREPARED AT THE REQUEST OF CHUCK ROYER, AGENT FOR HSG-D, HEREBY DEDICATED LLC. THE PURPOSE IS TO DIVIDE THAT REAL PROPERTY DESCRIBED UNDER DOCUMENT NUMBER 2021-7240141; A PROPERTY LINE ADJUSTMENT DEED MEMORIALIZED BY SURVEY RECORD 21-070-B (R1). BOTH TRACTS ADJUSTED BY THE AFOREMENTIONED DEED HAVE AN AREA OF 12.03 ACRES. AT LOT 6 532.00 THE REQUEST OF THE OWNER AND THEIR AGENT, THESE TRACTS ARE BEING DIVIDED EQUALLY BY AREA LOT 1 174,755 S.F. INTO SIX, 4.01 ACRE LOTS AS SHOWN HEREON. THE LOT CONFIGURATIONS WERE COMPUTED AT THE ш ц 174,627 S.F. 4.01 AC. DIRECTION OF MY CLIENT. 01.12'25" 4.01 AC. ALL SURVEY MONUMENTATION REPORTED IN SURVEY RECORD 21-070-B WAS FOUND AND HELD IN THIS SURVEY. THE 2" DIAMETER FENCE POST LOCATIONS AS CALLED OUT IN SAID SURVEY WERE TIED IN THE FIELD AND ALSO COMPUTED BY DISTANCE-DISTANCE INTERSECTION FROM MONUMENTATION SET IN SAID SS SURVEY. I FOUND THE COMPUTED LOCATION FIT WELL WITH THE MEASURED LOCATION IN ALL INSTANCES WITH EXCEPTION TO THAT POST LOCATED NEAR THE SOUTHWEST CORNER OF LOT 3 OF THIS PLAT. THIS POST LOCATION IS CALLED FOR IN THE SURVEY AND DEED AS THE CORNER; HOWEVER, I BELIEVE THIS S 89°45'00" W 549.40' POST HAS SINCE BEEN DISTURBED. I SET THE TRUE CORNER LOCATION ON LINE BETWEEN THE FOUND NORTHEAST AND SOUTHEAST CORNERS OF LOT 10, BLOCK 5 OF WESTLAND ESTATES, AND BY HOLDING THE DISTANCES FROM CONTROLLING MONUMENTATION PER SURVEY 21-070-B. N 89°45'00" E 469.56' THE NORTHEAST CORNER OF LOT 6 OF THIS PLAT (ALSO KNOWN AS THE C-W 1/16TH CORNER OF 3 3 SECTION 17) IS MARKED BY A 5/8" REBAR WITH YELLOW PLASTIC CAP (951) AS SET IN SURVEY NO. 11-137-B. A SECOND (ERRONEOUS) 5/8" REBAR WITH YELLOW PLASTIC CAP (951) SET IN SURVEY 1008.81' NO. 01-125-B BEARS N 02'32'19" W, 2.03 FEET FROM THE ACCEPTED CORNER LOCATION. SEE SURVEY NO. 11-137-B FOR FURTHER EXPLANATION OF THIS 1/16TH CORNER LOCATION. 0 0 LOT 5 THIS SURVEY WAS PERFORMED USING TWO TOPCON HIPER LITE+ GNSS UNITS OPERATED USING RTK 174,599 S.F. ш ш METHODS. THE BASIS OF BEARING IS NAD 83/11 OREGON NORTH STATE PLANE AS DETERMINED BY 4.01 AC. **01.05'01"** 01.05'06" LOT 2 GNSS MEASUREMENT. DISTANCES ARE GROUND, INTERNATIONAL FEET. 174,759 S.F. 4.01 AC. SS LEGEND SET 5/8" X 30" STEEL REBAR WITH 1-1/4" PINK PLASTIC CAP, MARKED \$ 89°45'00" W 431.46' FOUND 5/8" REBAR WITH YELLOW PLASTIC CAP AS REPORTED IN R1, UNLESS NOTED OTHERWISE. FOUND 5/8" REBAR WITH RED PLASTIC CAP AS REPORTED IN R2, UNLESS NOTED OTHERWISE. FOUND 1" IRON BAR PER R3. COMPUTED LOCATION PER R1. 2" DIA. IRON FENCE POST OCCUPIES 60' WIDE S.W. IAVE. CORNER POSITION. NOTHING FOUND OR SET, UNLESS NOTED OTHERWISE. INGRESS-EGRESS & UTILITY EASEMENT EASEMENT AS NOTED LOT 3 LOT BOUNDARY LINES 174,623 S.F. EXISTING FENCE LINE 4.01 AC. LOT 4) RECORD DATA REFERENCE FROM SURVEY RECORD R1 174,654 S.F. 4.01 AC. (661 93') RECORDS OF REFERENCE 661.86 N 88°46'16" E 679.99' R1: SURVEY NO. 21-070-B BY KEITH PRIMM, RECORDED 06-16-2021. (N 88'46'03" E 679.99') R2: PARTITION PLAT NO. 2018-24 BY LANCE KING, RECODED 12-31-2018. 2" DIA. IRON FENCE POST 5/8" REBAR W/YPC LS951 R3: WESTLAND ESTATES, BOOK 10, PAGE 5, TOWN PLATS, RECORDED 9-19-1972. BEARS N 67°52'41" E, 0.44' BEARS N 37.51'28" E, 0.32'-FROM SET LOCATION. SEE FROM COMPUTED LOCATION 387.63') DATUM STATEMENT HORIZONTAL DATUM: VERTICAL DATUM: CONTOUR INTERVAL: 3 3 NAD 83/11 OREGON NORTH STATE PLANE NAVD 88 01'10'31" 01'11'38" MAJOR: 5-FOOT L2(R3) S 01°12′50″ E 25.00 L3 S 01°18′24″ E 25.00 L3(R3) S 01°12′50″ E 25.00 L4 S 89°36′21″ W 45.07 L4(R1) S 89°35′57″ W 45.00 L5 N 88°46′16″ E 18.13 L5(R1) N 88°46′03″ E 18.06 L6 S 89°48′35″ W 60.19 L6(R2) S 89°44′29″ W 60.00 L7 S 89°41′36″ W 59.79 L7(R2) S 89°44′29″ W 60.00 L8 N 01°11′19″ W 7.66′ MINOR: 1-FOOT 528.00 P.O. BOX 447, HEPPNER, OR 97836 ZZ REGISTERED 541-379-0242 KENNY LAND SURVEYING **PROFESSIONAL** www.kennylandsurveying.com LAND SURVEYOR 200 PROPOSED SUBDIVISION LOCATED IN THE SW 1/4 OF SECTION 17, REVIEW COPY T4N. R28E, W.M., UMATILLA COUNTY, OREGON. OREGON JAN 12, 2016 CLIENT: MATTHEW PATRICK KENNY CHUCK ROYER / HSG-D, LLC 89374PLS RENEWS: 6-30-23 PROJECT: 22-03 DR: MPK CH: MPK DATE: APRIL 05, 2022 SHEET 1 OF 2

UMATILLA COUNTY PRELIMINARY FINDINGS & CONCLUSIONS ROYER RANCHETTES

SUBDIVISION #S-061-22, VARIANCE #V-360-22 Map 4N 28 17C, Tax Lot #1900, Account #121253 and Map 4N 28 17C, Tax Lot #200, Account #22099

- 1. APPLICANT: Hoot Royer, 2055 Minnehaha Rd., Hermiston, Oregon 97838
- 2. PROPERTY OWNERS: HSG-D LLC, 1730 SW Schaeffer Rd., West Linn, Oregon 97068
- 3. <u>LOCATION</u>: The property is located north of Westland Road and east of Agnew Road, about one-mile west of Hermiston City Limits.
- 4. PARCEL ACREAGE: Tax Lot 1900 = 12.03 acres, Tax Lot 200 = 12.03 acres
- 5. <u>REQUEST</u>: There are two requests associated with this application. The applicant's first request is to create a new rural residential subdivision. The applicant's second request is for a variance providing relief from the County's road development standard.

Proposed Subdivision: The proposed subdivision establishes six lots, which is the maximum amount of lots that could be developed on the subject tract per the four-acre minimum parcel size allowed by the zone. Proposed Lot 1 is currently developed with a manufactured home and the remaining five are undeveloped. (See the applicant's tentative plan map for lot configuration, plan details and proposed access.)

The applicant provides, each undeveloped lot will have its own water source either from an individual domestic well or through the sharing of a domestic well. Individual septic systems are proposed for each lot. Further, proposed Lot 1 has been inspected and determined to be suitable for a standard septic system by the Umatilla County Environmental Health Department however, site suitability reports for the remainder of the lots has not been submitted. Proposed Lot 1 currently contains a well and septic system which serve the existing manufactured home.

Conventional site built dwellings are planned for each proposed lot. The applicant has not submitted a draft of the proposed Covenants, Conditions and Restrictions.

Proposed Variance: The applicant proposes to dedicate a new road through the subdivision by extending Horizon Lane and connecting to Southwest 'I' Avenue to provide access to Agnew Road. The substandard width of Southwest 'I' Avenue is outside the boundaries and ownership of the proposed Royer Ranchettes subdivision, and it is considered pre-existing and non-conforming to the current road standard. Under the current development code, easements serving more than four properties are typically established at 60-feet wide. Therefore, the applicant is requesting relief to the access easement width requirement through a variance request to reduce, or vary, the County Subdivision "S-1" 60-foot easement width standard.

6. PROPOSED LOT ACREAGE:

Lot 1=4.01 ac Lot 3=4.01 ac Lot 5=4.01 ac Lot 2=4.01 ac Lot 4=4.01 ac Lot 6=4.01 ac

7. COMPREHENSIVE PLAN MAP DESIGNATION: Rural Residential

- 8. ZONING: RR-4 Zone (Rural Residential four-acre minimum parcel/lot size)
- 9. <u>ACCESS</u>: Lot 1 is served by an existing private access easement from Horizon Lane. Lots 2, 3, 5 and 6 are to be served by extending Horizon Lane south and west to connect to Agnew Road via Southwest 'I' Avenue. Lot 4 is to be accessible via Westland Road with an existing road access permit issued by Umatilla County Public Works Department.
- 10. <u>ROAD TYPE</u>: Horizon Lane is a 60-foot wide graveled two-lane private road. As shown in the tentative plan, the applicant plans to extend Horizon Lane south and west to connect to Agnew Road via Southwest 'I' Avenue. The proposed road is required to be improved with a 22-ft wide gravel road surface. Westland Road #1215 is a two-lane paved County Road which is proposed to provide access to Lot 4.
- 11. <u>EASEMENTS</u>: HSG-D, LLC granted an easement to benefit real property commonly described as Map 4N 28 17C, Tax Lots 200 and 1900. The purpose of creating this 60-ft wide easement area was for the extension of Horizon Lane south and west to aid in further development of properties.
- 12. <u>LAND USE</u>: The property is planned and zoned for rural residential use as rural home sites to provide space for rural services, a limited number of farm animals and pasture.
- 13. <u>ADJACENT LAND USE</u>: The property is zoned rural residential, RR-4. Likewise, the properties to the north, east and west of the property are zoned RR-4. Properties to the south are zoned Exclusive Farm Use (EFU) and generally used for farming. Immediately south of this proposal is Umatilla County Fire District #1, station 23, a permitted use within the EFU zone. Additionally, there are two tax lots which contain storage buildings used by Columbia Basin Storages Inc., a permitted use related to farming in an EFU zone.

14. SOILS: The properties consist of the following soil:

Unit Number, Soil Name, Description & Slope	Land Capability Class		
Unit Number, Son Name, Description & Stope	Dry	Irrigated	
74B: Quincy fine sand, 0 - 5 percent slopes	7e	4e	
75E: Quincy loamy fine sand, 0 - 5 percent slopes	7e	бе	
76B: Quincy loamy fine sand, gravelly substratum, 0 - 5 percent slopes	7e	4e	

15. BUILDINGS: Proposed Lot 1 is currently developed with a manufactured home.

- 16. <u>UTILITIES</u>: Electricity is provided by Umatilla Electric and currently exists over proposed lot 1 of the tentative plan. Additionally, electricity is also available from Westland Road.
- 17. <u>WATER AND SANITATION</u>: Proposed Lot 1 contains a septic system and well that serve the existing manufactured home. The applicant provides that future purchasers will be responsible for installing wells and septic systems on the remaining lots.
- 18. <u>IRRIGATION</u>: The property is located within Westland Irrigation District. The applicant provides that the property does not have irrigation water rights.
- 19. <u>OTHER</u>: Before subdivisions can be accepted for recording, all property taxes must be paid in full including, if applicable, prepayment of the current tax year. This will be noted in the conditions that taxes must be paid prior to recording the final subdivision plat. The property may need to be disqualified from the Farm Deferral program, and may have to pay the last 10 years of deferred taxes. It is recommended that the applicant consult with the County Taxation department, however, the disqualification is not a condition of this approval, rather, it will be addressed as due property taxes at the time of plat recording.
- 20. PROPERTY OWNERS & AGENCIES NOTIFIED: June 3, 2022
- 21. <u>PUBLIC HEARING DATE</u>: A public hearing before the Umatilla County Planning Commission is scheduled for June 23, 2022 at 6:30 pm.
- 22. <u>AGENCIES NOTIFIED</u>: County Public Works Director, County Surveyor, County Environmental Health, County Assessor, County GIS/Mapping Department, Oregon State Water Resources, City of Hermiston, Westland Irrigation District, Umatilla County Fire District #1 and Umatilla Electric.
- 23. COMMENTS: Comments are pending.
- 24. <u>CRITERIA FOR APPROVAL, TYPE I LAND DIVISION "SUBDIVISION"</u>, contained in Section 152.666(6) of the Development Code.

Following are a list of the standards of approval applied to a rural residential subdivision¹. Included is information gathered from the tentative plan and the review of the proposed access, road improvements, traffic potential, and rural facilities to serve rural residential development. The standards are provided in underlined text and responses are provided in standard text.

(a) Complies with applicable elements of the Comprehensive Plan, including, but not limited to, policies listed in the public facilities and services and transportation elements of the Comprehensive Plan.

<u>Sewage Disposal</u>: The property owner understands individual septic systems are necessary to serve

¹ ORS 92.010 (16) "Subdivide land" means to divide land to create four or more lots within a calendar year." UCDC 152.003 "Subdivide Land. To divide land into four or more lots within a calendar year."

PRELIMINARY FINDINGS AND CONCLUSIONS Royer Ranchettes, Type I Request, #S-061-22 Page **4** of **10**

each undeveloped lot. Since the proposed lots are greater than four acres in size, a site evaluation from County Environmental Health is not required as part of the subdivision request. A subsequent condition of approval is imposed that Lots 2 through 6 receive necessary permits (including septic approval from Umatilla County Environmental Health) prior to future development.

<u>Domestic Water</u>: Domestic water wells are under the authority of Oregon State Water Resources. Domestic wells are exempt wells and do not require a water right. Each exempt well allows 15,000 gallons per day of household usage including irrigation of up to one half acre of lawn and landscaping per well. The applicant provides that the future purchaser of each subdivision lot will be responsible for receiving exempt well approval and costs of drilling a well.

<u>Irrigation Water</u>: The applicant provides that the subject parcels do not have irrigation water rights. However, the property is within the Westland Irrigation District and is required to meet the district's standards. A precedent condition of approval is imposed to provide verification from Westland Irrigation District that irrigation standards have been met. This can be satisfied with a signature on the final subdivision plat.

<u>Fire Protection</u>: The subject property is within Umatilla County Fire District #1 and the district provides fire protection services to the area. As shown in the tentative plan, emergency access would be provided by extending Horizon Lane south and west to connect to Agnew Road via Southwest 'I' Avenue. The proposed road is required to be improved to meet the S-1 County Road Standard to accommodate large firefighting equipment by the fire protection service provider. The applicant is required, as a condition of approval, to provide confirmation from Umatilla County Fire District #1 that this connection is adequate for emergency vehicles ingress and egress.

Access and Road Improvements:

The applicant proposes to dedicate a new road through the subdivision by extending Horizon Lane and connecting to Southwest I' Avenue to provide access to Agnew Road. The County's Transportation Plan (TSP) requires right-of-way within subdivisions to have a width of 60-feet, with a minimum of two, 11-foot travel lanes. The County Road Department standard is a Subdivision "S-1" standard. The S-1 standard consists of a crushed gravel surface compacted to a thickness of 8 inches. The applicant's plan proposes one (1) 60-foot access easement, with the exception of Southwest T' Avenue. Southwest T' Avenue is a 50-foot wide public right-of-way, outside the boundaries and ownership of the proposed Royer Ranchettes subdivision, and it is considered pre-existing and non-conforming to the current road standard. The applicant requests a variance to provide relief to the access easement width requirement through a variance request to reduce, or vary, the S-1 standard.

A precedent condition of approval is imposed to improve the extension of Horizon Lane and existing Southwest 'I' Avenue to the County Subdivision "S-1" standard. A diagram of the S-1 road standard is attached.

<u>Road Signs and Naming</u>: Private roads serving as access to three or more buildings² are required to be named. The applicant proposes extending Horizon Lane and utilizing Southwest 'I' Avenue to

² County Code of Ordinances, Addressing Chapter 93.05 – Definitions. "Building. A building designed for human occupancy, such as a residence or place of business, or other buildings as determined by the Planning Department."

PRELIMINARY FINDINGS AND CONCLUSIONS Royer Ranchettes, Type I Request, #S-061-22 Page **5** of **10**

serve Lots 1-3, 5 and 6. Currently there is no road sign at the intersection of Southwest 'I' Avenue and Agnew Road. Therefore, to create consistency in road naming convention and providing an increase in public safety and assistance to the traveling public, it was recommended by County Dispatch the road is renamed to Horizon Lane.

The condition requiring the installation of a road sign for Horizon Lane at the intersection with Agnew Road is imposed. The applicant is responsible for paying for the sign and the County Road Department is the agency that would install the sign. The sign may be installed either on the applicant's property near the County right of way, or within the County right of way, where allowed by County Public Works.

A precedent condition of approval is imposed that Southwest T' Avenue is renamed to Horizon Lane.

A precedent condition of approval is imposed that the approved road name be shown on the final subdivision plat and a sign is installed where allowed by County Public Works.

Addressing: Currently a manufactured home is sited on proposed Lot 1, the dwelling is addressed as 29597 Horizon Ln. Lot 1's proposed access will continue to be from Horizon Lane. There are no other dwellings on the property, therefore, no addresses will need to change due to the creation of the proposed road connection from Horizon Lane to S.W. I Ave. Vacant lots created as part of the subdivision will receive rural addresses when future permits are issued for development.

<u>Road Improvement Agreements</u>: Over time additional road impacts occur and future upgrading and realignment of roads become necessary. An Irrevocable Consent Agreement (ICA) is required when there are new parcels or lots added along county roads, public roads and private lanes. The ICA is for participation in future road upgrading which runs with the property and is binding on the heirs, assigns and all other successors in interest to the owner of the property, according to the interest of the property, and does not operate as a personal contract of the owner.

A few Irrevocable Consent Agreements (ICAs) are required for the subdivision approval and imposed as precedent conditions of approval:

- An agreement for future participation in improvements to Agnew Road to serve Lots 1 through 3, 5 and 6, if and when, a Local Improvement District is formed for road improvements along this roadway is imposed as a condition of approval.
- An agreement for future participation in improvements to Horizon Lane to serve Lots 1 through 3, 5 and 6, if and when, a Local Improvement District is formed for road improvements along this roadway is imposed as a condition of approval.
- An agreement for future participation in improvements to Westland Road to serve Lot 4, if and when, a Local Improvement District is formed for road improvements along this roadway is imposed as a condition of approval.
- (b) Complies with the Statewide Planning Goals adopted by the Land Conservation and Development Commission (LCDC), until the comprehensive Plan is "acknowledged." The Umatilla County Comprehensive Plan was acknowledged October 24, 1985, by the State Land Conservation

PRELIMINARY FINDINGS AND CONCLUSIONS Royer Ranchettes, Type I Request, #S-061-22 Page 6 of 10

- & Development Commission (LCDC). The Plan designates the subject property and surrounding properties for rural residential use. The applicant's proposal will create a total of six rural residential lots. This property and properties in the vicinity are designated rural residential as part of the County adopted and State acknowledged Comprehensive Plan.
- (c) <u>Complies with provision of 152.019</u>, <u>Traffic Impact Analysis</u>, as applicable. A Traffic Impact Analysis (TIA) is required to be submitted with a land use application when the proposal is projected to cause an increase in traffic volume by 250 or more Average Daily Trips (ADT). A single family dwelling generates approximately 9.52 ADT on week days. The applicant's proposal will add five developable lots (one lot of six is already developed), one dwelling per lot, and therefore total less than 250 ADT. Therefore, the TIA is not applied to the applicant's request.
- (d) <u>Complies with applicable provisions listed in the zoning regulations of this chapter;</u> The subject properties are zoned Rural Residential four acres minimum (RR-4).

<u>Lot Size</u>: All proposed lots will conform to or exceed the 4-acre minimum parcel size for the RR-4 zone.

<u>Setbacks</u>: All proposed lots show adequate area available for dwellings, accessory structures, septic systems and a water source within the zoning setback requirements. Setback standards will be enforced at the time development is proposed. A site plan was submitted that verified the existing structure on Lot 1 will conform to setback requirements.

Flood Hazard Areas: The subject parcels are not located within a Special Flood Hazard Area.

(e) <u>Complies</u> with the applicable provisions, including the intent and purpose of the Type I regulations listed in this chapter;

<u>Subdivision Name</u>: The applicant has selected Royer Ranchettes as the subdivision name. The County Surveyor or the County GIS Manager must approve new subdivision names to avoid duplicate names. The applicant's subdivision name, Royer Ranchettes, had not yet been confirmed by the County GIS Manager as an acceptable subdivision name. This is because the subdivision plat has not been submitted to County GIS or County Surveyor. A condition of the subdivision approval is imposed to place the approved subdivision name on the Final Subdivision Plat, prior to recording the plat.

- (f) The Tentative Plan conforms and fits into the existing development scheme in the area, including the logical extension of existing streets [roads] and public facilities through the tentative plan; The subject property and the surrounding properties are plan designated and zoned for rural residential development. The existing development scheme is rural residential with some pasture land used as rural home sites. Once access and utility easement are proposed, which will be dedicated as a public road on the final Subdivision Plat and are required to be named. There are no public facilities such as public water and sewer systems that may be extended into the rural area.
- (g) Complies with other specific requirements listed in Section 152.667 for approval of subdivisions within multiple use areas. The subdivision is not proposed within an adopted Comprehensive Plan

multiple use designated area. Therefore, specific requirements in Section 152.667 are not applied.

25. STANDARDS OF THE UMATILLA COUNTY DEVELOPMENT CODE FOR VARIANCES, Section 152.627, Circumstances for Granting a Variance, contains the criteria of approval for reviewing a variance. The standards of approval are underlined, the responses and findings are provided in standard text.

§ 152.627 CIRCUMSTANCES FOR GRANTING A VARIANCE.

A variance may be granted under *some or all* of the following circumstances:

(A) Exceptional or extraordinary circumstances apply to the property which do not apply generally to other properties in the same zone or vicinity, and result from lot size or shape, topography, or other circumstances over which the owners of property since enactment of this chapter have had no control;

Southwest 'I' Avenue is an existing 50-foot wide, unimproved right-of-way. Deed research conducted by the Umatilla County Planning Department and the applicant's surveyor found that the public right-of-way was dedicated in 1972 as part of the plat for Westland Estates (Book 10, Page 5 Town Plat of Umatilla County, OR). The applicant proposes to dedicate a new public road through the subdivision by extending Horizon Lane and connecting to Southwest 'I' Avenue to provide access to Agnew Road. The substandard width of Southwest 'I' Avenue is outside the boundaries and ownership of the proposed Royer Ranchettes subdivision, and it is considered pre-existing and non-conforming to the current road standard. Under the current development code, easements serving more than four properties are typically established at 60-feet wide. Therefore, the applicant is requesting relief to the access easement width requirement through a variance request to reduce, or vary, the County Subdivision or "S-1" 60-foot easement width standard.

Umatilla County finds that the applicant does not own or have authority over Southwest 'I' Avenue and did not have control over the development of the 50-foot easement when it was dedicated as part of Westland Estates. Thus, Umatilla County finds that there are indeed exceptional or extraordinary circumstances over which the owners of property since enactment of this chapter have had no control. This criterion is met.

(B) The variance is necessary for the preservation of a property right of the applicant substantially the same as possessed by the owner of other property in the same zone or vicinity;

The applicant provides that Southwest 'I' Avenue is necessary for the landowner to exercise legal right of ingress-egress and utility needs to serve their property and the proposed subdivision. Any member of the general public would have the right to use this roadway in a similar manner.

Umatilla County finds to preserve the applicant's property right to subdivide the subject property and provide access and connectivity, a variance is necessary to provide relief from the S-1 standard. Because the existing right-of-way (Southwest 'I' Avenue) would serve four or

PRELIMINARY FINDINGS AND CONCLUSIONS Royer Ranchettes, Type I Request, #S-061-22 Page **8** of **10**

more parcels, the current land division standards for access is a 60-foot wide easement or right-of-way. The applicant's variance request to this standard would substitute, or allow, the use of the existing 50-foot right-of-way in place of a 60-foot easement. Thus, approval of the variance would allow the applicant to pursue their right for a subdivision, which are the same property rights that would be possessed by owners of other property in the same zone or vicinity. This criterion is met.

(C) The variance would not be materially detrimental to the purposes of this chapter, or to property in the same zone or vicinity in which the property is located, or otherwise conflict with the objectives of any county plan or policy;

The applicant provides that utilization of Southwest 'I' Avenue would transform an unimproved and unmaintained area of public right-of-way to a road structure built to county standards and that use of the right-of-way would have only positive material effects on area landowners while increasing safety and aesthetics in the area.

Umatilla County finds that even though the variance would allow a deviance from the required width of the Southwest 'I' Avenue right-of-way, the applicant's proposed road pattern of connecting Horizon Lane to Agnew Road by utilizing an already platted roadway (Southwest 'I' Avenue) is consistent with county plans and policies, specifically Umatilla County Development Code Section 152.6843. In addition, the road will be constructed at a width that meets the county road standard. Therefore, the variance would not be materially detrimental to the purposes of this chapter, or to property in the same zone or vicinity in which the property is located, or otherwise conflict with the objectives of any county plan or policy. This criterion is met.

(D) The variance requested is the minimum variance which would alleviate the hardship. The applicant provides that the variance is necessary to provide access to a new 6-lot subdivision. The road right-of-way within the boundaries of the proposed subdivision will be dedicated at a width of 60 feet, which complies with the county standard. The applicant proposes to utilize Southwest 'I' Avenue to connect to Agnew Road. However, the fact that the road was dedicated at a width of 50 feet in 1972, which is now substandard, is out of the applicants control.

Umatilla County finds that the applicant's proposal to provide access to the subdivision requires the use of Southwest 'I' Avenue, which was dedicated in 1972 at a width of 50 feet. The applicant does not request a deviation from the existing 50-foot width. Therefore, the variance requested is the minimum variance which would alleviate the hardship. This criterion is met.

<u>DECISION</u>: THE ROYER RANCHETTES SUBDIVISION, #S-061-22 & VARIANCE, #V-360-22 REQUEST COMPLIES WITH THE STANDARDS OF THE UMATILLA COUNTY

³ Umatilla County Development Code Section 152.684 – "Roads and recorded easements for access purposes are laid out so as to conform, within the limits of the development standards, to the plats of subdivisions and maps of partitions already approved for adjoining property unless the Planning Director determines it is in the public interest to modify the road pattern."

DEVELOPMENT CODE, SUBJECT TO THE FOLLOWING CONDITIONS OF APPROVAL:

The following "Precedent Conditions" shall be completed prior to issuance of final approval signified by recording of the final subdivision plat.

- 1. Pay public notice fee charges to the Umatilla County Planning Department.
- 2. Sign and record an Irrevocable Consent Agreement for future participation in improvements to Agnew Road to serve Lots 1 through 3, 5 and 6, if and when, a Local Improvement District is formed for road improvements. (Document provided by the Planning Department.)
- 3. Sign and record an Irrevocable Consent Agreement for future participation in improvements to Horizon Lane to serve Lots 1 through 3, 5 and 6, if and when, a Local Improvement District is formed for road improvements. (Document provided by the Planning Department.)
- 4. Sign and record an Irrevocable Consent Agreement for future participation in improvements to Westland Road to serve Lot 4, if and when, a Local Improvement District is formed for road improvements. (Document provided by the Planning Department.)
- 5. Submit and receive approval for the Road Naming Application of the private easement serving Lots 1 through 3, 5 and 6, renaming "Southwest I Avenue" to "Horizon Lane". If the road renaming is approved, install a new road sign at the intersection with Agnew Road, at a location approved by the Umatilla County Public Works Department.
- 6. Improve the extension of Horizon Lane and Southwest 'I' Avenue to the County Subdivision "S-1" road standard. The S-1 road standard consists of a 22-ft wide, nominal compacted 8-inch crushed gravel surface road.
 - [Verification roadway improvements have been completed to County Subdivision (S-1) standards may be provided by a combination of photos of the road improvements and receipt copies for gravel and services by the road contractor, or by written verification from a licensed Civil (road) Engineer that County Subdivision (S-1) standards have been met.]
- 7. Provide confirmation from Umatilla County Fire District #1 that the proposed public road consists of adequate area for emergency vehicles to ingress and egress for the road serving Lots 1-3, 5 and 6.
- 8. Provide verification from Westland Irrigation District that irrigation standards have been met. This can be satisfied with a signature on the final subdivision plat.
- 9. Pay and/or pre-pay property taxes prior to recording the final subdivision plat map.
- 10. Provide a draft copy of the Subdivision Covenants, Conditions and Restrictions to County Planning.

PRELIMINARY FINDINGS AND CONCLUSIONS Royer Ranchettes, Type I Request, #S-061-22 Page ${\bf 10}$ of ${\bf 10}$

- 11. Receive subdivision name approval for Royer Ranchettes from County GIS or the County Surveyor.
- 12. Submit a preliminary subdivision plat that meets county and state plat requirements to County Planning, County GIS, and the County Surveyor.

The following "Subsequent Conditions" may consist of on-going requirements and conditions to be fulfilled following approval of the Tentative Subdivision Plan Plat:

- 1. Within two years, record the final subdivision plat that meets county and state plat requirements. The subdivision name, Royer Ranchettes, must be placed on the subdivision plat. The plat shall show the access/utility easements as shown on the tentative plan survey map. In addition, the plat shall contain the approved road name on the face of the plat.
- 2. Obtain zoning permits from the Umatilla County Planning Department to place structures on a lot with an approved site plan showing setbacks, driveways, utilities, etc.
- 3. Obtain all other permits necessary for development (i.e. septic, building, etc.)

UMATILLA COUNTY PLANNING COMMISSION

Dated the	day of	, 20
	•	
Suni Danforth, Cl	hair	
Umatilla County	Planning Commissio	n

Umatilla County

Department of Land Use Planning



DIRECTOR ROBERT WALDHER

MEMO

LAND USE PLANNING, ZONING AND PERMITTING **TO:** Umatilla County Planning Commission

FROM: Megan Davchevski, Planner

DATE: June 16, 2022

CODE ENFORCEMENT RE: June 23, 2022 Planning Commission Hearing

Vazza Verification of Non-Conforming Use, LUD-28-22

Map 5N 29 33, Tax Lot 1001

SOLID WASTE COMMITTEE

CC: Robert Waldher, Planning Director

SMOKE MANAGEMENT

GIS AND MAPPING

RURAL ADDRESSING

LIAISON, NATURAL RESOURCES & ENVIRONMENT

PUBLIC TRANSIT

Request

The applicants request verification of a non-conforming use occurring on Tax Lot 1001 located on Assessor's Map 5N 29 33. The application requests verification of two uses: an apiary and repair of associated farm equipment and an automotive/equipment repair business. Beekeeping (apiary) and associated farm equipment repair is considered a farm use. Farm uses are allowed outright in the Rural Residential 4-acre minimum zone and thus do not require permits. The application and applicants' narratives address both the beekeeping operation and the automotive/equipment repair business, however, only the automotive/equipment repair business requires a determination of verification of non-conforming use.

A supplemental narrative provided by the applicants is included as an attachment. The narrative provides a timeline of the uses occurring on the subject property since it was first rented by Vazza Farms in 1981 and then purchased in 1992. The applicants provided a letter of support from their neighbor, Dennis Lovely. Following clarification questions from Planning Staff, the applicants provided an additional narrative. These letters and other supporting documents are included in the hearing packets.

Location

The property is located north of Highway 207 and west of Cabana Road, approximately 3 miles north-east of the City of Hermiston.

Standards

The Standards of Approval are found in the Umatilla County Development Code 152.600, Verification of Non-Conforming Use. Standards for reviewing a verification of a non-conforming use generally consist of evaluating evidence to determine when the use was established, if it was lawful in accordance with zoning ordinances at the time, and if the use has continued for the last ten years. The applicant must be able to demonstrate that all of the standards are met. The burden of proof remains on the applicant.

Notice

Notice of the applicant's request and the public hearing was mailed on June 3, 2022 to the owners of properties located within 250-feet of the perimeter of Tax Lot 1001.

Memo

Planning Commission Hearing – June 16, 2022

Notice also was published in the *East Oregonian* on June 11, 2022 notifying the public of the applicants' request before the Planning Commission on June 23, 2022.

Conclusion

Staff have compiled the applicants' evidence and have presented the criteria with evidence in the staff report. As outlined in the staff report, unless the applicants provide additional information before the Planning Commission, the automotive/equipment repair business <u>does not</u> satisfy the approval standards.

Decision

To summarize, the Planning Commission is tasked with determining that all of the below requirements are met for each proposed use:

- 1) First and foremost an applicant must provide proof that the use of any building, structure or land existed as a "lawful" use at the time the law was applied or changed.
- 2) Counties may adopt and provide an option for an applicant to establish a "rebuttable presumption" by the submission of proof of the existence, continuity, nature and extent of the use for the 10-year period immediately preceding the date of application. Proof of the use for the 10-year period is sufficient to entitle the applicant to a rebuttable presumption.

This presumption may be rebutted by evidence in opposition to the applicant's proof. Proof that a use "existed" 10 years ago does not mean that the use existed when the zoning or other land use regulation was first applied more than 10 years ago or that the use existed "legally" at that time. This burden remains on the applicant and must be met.

- 3) <u>Applicants cannot be required to provide more than 20 years of proof of existence as an element of continuity</u> of use lawfulness. The applicant must prove:
 - a. That the use, when initiated, was a legal use allowed in the zone and the applicant complied with the permit requirements (if any) to establish the use, and
 - b. The use has existed continuously for at least 10 years, but the applicant cannot be required to prove more than 20 years of continual existence.

The decision made by the Planning Commission is final unless timely appealed to the County Board of Commissioners.

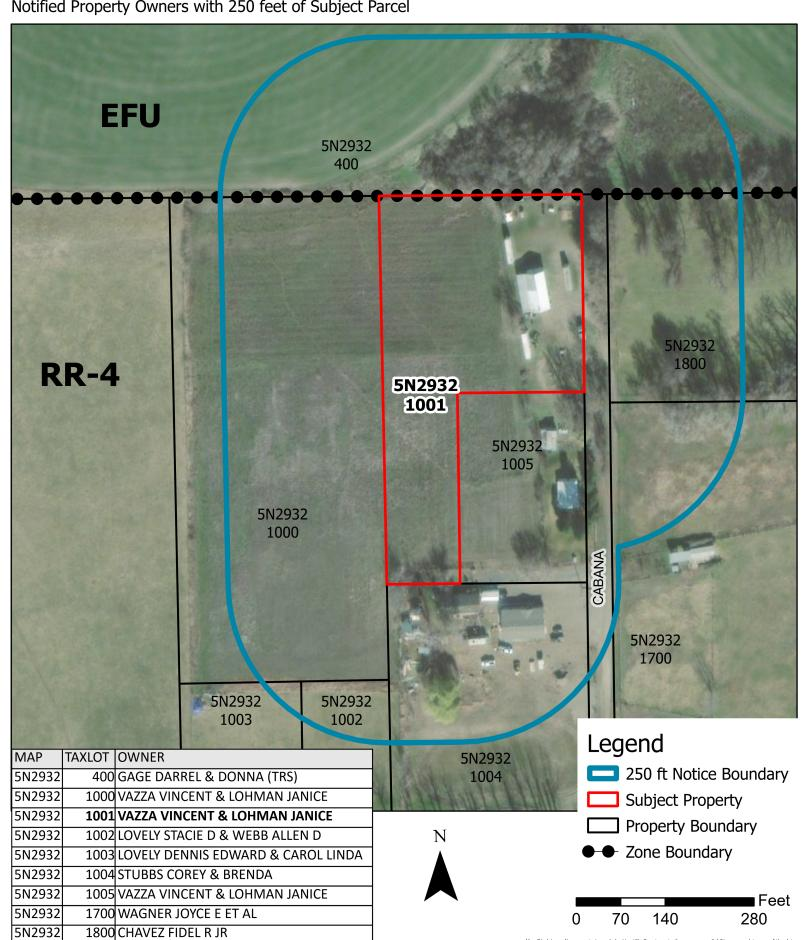
UMATILLA COUNTY PLANNING COMMISSION HEARING – JUNE 23, 2022 LAND USE DECISION REQUEST #LUD-285-22 VINCENT VAZZA & JANICE LOHMAN, APPLICANTS / OWNERS PACKET CONTENT LIST

1.	Staff Memo to Planning Commission	Pages 1-2
2.	Vicinity and Notice Map	Page 4
3.	Staff Report & Preliminary Findings	Pages 5-14
4.	Attachments: Supporting Documents	
	Deed of the Subject Property	Pages 15-17
	Supplemental Narrative	Page 19
	Letter of Support from Dennis Lovely	Page 21
	Jim Abell Transaction Reports	Pages 23-26
	Rent Ledgers	Pages 27-28
	Repair Service Invoices	Pages 29-36
	DMV Title, dated July 6, 1982	Page 37
	Hermiston Herald Clippings, dated August 6, 1980	Pages 39-40
	Kodak Slip with Address, Dated August 14	Page 41
	Site Plan	Page 43
	Planning Staff Questions and Applicant Response	Pages 45-46
	Oregon Secretary of State Business Registry Information	Pages 47-49
	Farm Exemption Permits dated March and May 1982	Pages 51-54

APPLICANT/OWNER: VINCENT VAZZA & JANICE LOHMAN

MAP: 5N2932 TAX LOT: 1001

Notified Property Owners with 250 feet of Subject Parcel



UMATILLA COUNTY PLANNING COMMISSION PRELIMINARY FINDINGS AND CONCLUSIONS VERIFICATION OF NON-CONFORMING USE LAND USE DECISION #LUD-285-22 ASSESSORS MAP #5N 29 33; TAX LOT #1001, ACCOUNT #130304

1. APPLICANTS: Vincent Vazza and Janice Lohman, 77225 Colonel Jordan Road,

Hermiston, OR 97838

2. OWNERS: Vincent Vazza and Janice Lohman, 77225 Colonel Jordan Road,

Hermiston, OR 97838

3. REQUEST: The applicants/owners are requesting verification of a non-conforming use

to continue the use of the subject property as an apiary with accessory beekeeping equipment repair and an automotive/equipment repair

business.

Beekeeping and associated beekeeping equipment repair is considered a farm use and therefore allowed outright under the current RR-4 zoning. Because beekeeping is an outright use under the current Development Code, it cannot be considered a non-conforming use and therefore does not require verification. The application and applicants' narrative address both uses, however, beekeeping is not required to meet the non-conforming use standards as detailed in this report.

Automotive and equipment repair in the RR-4 zone is not an outright use and would require land use approval. The applicant provides the automotive and equipment repair business was established at this location prior to Umatilla County's current zoning ordinance. Therefore, the automotive/equipment repair business needs to satisfy the verification of non-conforming use standards.

4. LOCATION: The property is located north of Highway 207 and west of Cabana Road,

approximately 3 miles north-east of the City of Hermiston.

5. SITUS: The site address is 80720 North Cabana Road, Hermiston, OR 97838.

6. ACREAGE: The subject property is assessed as 3.15 acres

7. COMP. PLAN: Rural Residential

8. ZONING: Rural Residential – 4 acre minimum (RR-4).

9. ACCESS: The subject property has access to/from Cabana Road, County Road

#1257.

10. ROAD TYPE: Cabana Road is a two-lane, gravel, County roadway, County Road #1257.

11. EASEMENTS: There is a 15-foot wide access easement on the subject property, the

easement is located on the southern portion of Tax Lot #1001. According to deed records, the access easement benefits Tax Lot #1000 to the west.

12. LAND USE: The subject property is zoned for residential use. However, the applicant

provides that the subject property has historically been used for farming and an automotive/equipment repair business. Umatilla County Planning property files only contain two farm exemption permits, both issued in 1982, one in March and the second in May. More information about the history of the subject property is included in Items #21, #22 and #26

below.

13. SURROUNDING USE: Parcels east, west, and south of the subject property are zoned for

residential use and primarily consist of single family dwellings, accessory buildings, and irrigated pastures. The property to the north is zoned Exclusive Farm Use (EFU) and appears to be in circle pivot irrigation.

14. BUILDINGS: There is one 30 foot by 60 foot multipurpose shop building that is used for

storage and farm equipment repair. This building was permitted with a

farm exemption signature in 1982.

15. UTILITIES: Umatilla Electric Cooperative provides electrical service to this property.

16. RURAL FIRE: The subject property is within Umatilla County Fire District #1.

17. IRRIGATION: The subject property is within the Hermiston Irrigation District.

18. WETLANDS: National Wetland Inventory (NWI) mapping indicates Freshwater

Forested/Shrub wetlands cover a majority of the subject property.

Wetlands are not apparent on a recent aerial image.

19. FLOODPLAIN: The subject property is not located within a mapped floodplain.

20. WATER/SEWER: The applicant provides the subject property contains a domestic well and

an onsite septic system.

21. PERMITTING HISTORY: According to County Planning property files, only two farm

exemption sign-offs are on file for the subject property, both were signed in 1982. In March 1982, a farm storage building was approved. In May 1982, a storage building for hay and bees was approved. During this time period, farm exempt permit requirements were minimal, thus, the size of the buildings and locations are unknown. No other land use approvals have

been issued.

PRELIMINARY FINDINGS AND CONCLUSIONS Vazza/Lohman Verification of Non-conforming Use Land Use Decision #LUD-285-22 Page 3 of 9

22. CHAIN OF TITLE: The following provides the chain of title since 1969. Land use ordinances were first adopted by Umatilla County on July 19, 1972.

March 31, 1969 John R. Halladay SR. and Josie Halladay convey to James C. and Mary Halladay

Book 299, Page 128, Umatilla County Deed Records.

September 26, 1972 Mary Halladay conveys to James C. Halladay Reel 58, Page 1390, Umatilla County Deed Records.

<u>August 22, 1989</u> James C. Halladay conveys to John R. Halladay, SR. Reel 183, Page 677, Umatilla County Deed Records.

October 28, 1992 John R. Halladay SR. conveys to Vincent C. Vazza and Janice H. Lohman.

Reel 227, Page 467, Umatilla County Deed Records.

23. NOTICES SENT: Hearing notices to adjacent property owners and agencies were sent on Friday, June 3, 2022. Notice also was published in the East Oregonian on June 11, 2022.

24. AGENCIES: Oregon State Building Codes, Oregon Water Resources Department,

Umatilla County Assessor, Umatilla County Counsel, Umatilla County Public Works, Umatilla County Environmental Health, Umatilla County Code Enforcement, Umatilla Electric and Umatilla County Fire District

#1.

25. HEARING: A public hearing will be held before the Umatilla County Planning

Commission on Thursday, June 23, 2022 at 6:30 PM. The meeting will be

held in virtual format only.

26. COMMENTS: Comments are pending.

27. STANDARDS OF THE UMATILLA COUNTY DEVELOPMENT CODE FOR VERIFICATION OF NON-CONFORMING USE: The applicable criteria for Verification of Non-Conforming Use are found in Umatilla County Development Code (UCDC) Section 152.600. The criteria and standards of approval are listed below and <u>underlined</u>. Findings are provided in standard text.

UCDC §152.600: VERIFICATION OF NON-CONFORMING USE

(A) A property owner may make application to the Planning Department to verify the lawful use of a building or a structure or of any land or premises lawfully existing at the time of a change in the official zoning maps or ordinances.

The applicants' request stems from a code violation. Code Enforcement discovered that

PRELIMINARY FINDINGS AND CONCLUSIONS Vazza/Lohman Verification of Non-conforming Use Land Use Decision #LUD-285-22 Page 4 of 9

an automotive/equipment repair business was operating without permits in March 2022. The applicants/owners state that the operation has been existing for decades, therefore, Planning Staff encouraged them to apply for a verification of a non-conforming use.

The applicant provides they began renting the property in 1981 from John Halladay. The use was an apiculture operation with farm machine and farm equipment repair being a portion of the beekeeping operation. The applicant provides that outside automotive/equipment repair work for individuals has also been in operation since 1981.

The applicants' purchased the property in 1992 from Mr. Halladay. Subsequently, in 2002 the applicants' beekeeping operation was primarily relocated to a property located elsewhere in Umatilla County with bees being periodically placed back on the subject property. In addition to the beekeeping operation, the land has also been leased and planted with melons, corn and test plots. Since 2007, Jim Abell has been renting the farm exempt building and working on specialized equipment, vehicles and automotive for Vazza Farms, as well as, other businesses and individuals.

County Planning has two farm exemption sign-offs on file for the subject property, both were signed in 1982. In March 1982, a farm storage building was approved. In May 1982, a storage building for hay and bees was approved. During this time period, farm exempt permit requirements were minimal, thus, the size and locations of the buildings are unknown. The applicant's recent site plan demonstrates only one building is on the property today.

In 1981 the County's 1972 Zoning Ordinance applied. The subject property was zoned F-1, Exclusive Farm Use under the County's 1972 Zoning Code. Under the 1972 Zoning Ordinance, automobile service stations were permissible with a zoning permit in the General Commercial (C-1) and Tourist Commercial (C-2) zones; and conditionally allowed with a Conditional Use Permit (CUP) in the Light Industrial (M-1) zone.

The F-1 zone in the 1972 Zoning Ordinance permitted commercial activities that were **only in Conjunction with Farm Use**, through a Conditional Use Permit.

In 1983, through the adoption of the Umatilla County Comprehensive Plan and Development Code, the subject property and nearby properties were re-zoned to RR-4, Rural Residential 4-acre minimum.

Under the RR-4 zone in the 1983 Development Code as well as in the County's current Development Code, an automotive repair business could be applied for through a Conditional Use Permit (CUP) as a Home Occupation. The Conditional Use Permit application would be a separate action from the current Land Use Request.

The Umatilla County Planning Commission finds the applicant is requesting verification of the automotive and equipment repair business.

PRELIMINARY FINDINGS AND CONCLUSIONS Vazza/Lohman Verification of Non-conforming Use Land Use Decision #LUD-285-22 Page 5 of 9

The Umatilla County Planning Commission may find that in 1981 the automotive repair business required land use approval and was not obtained.

The Umatilla County Planning Commission may find the automotive repair business was **<u>not</u>** lawfully existing at the time the zoning ordinances and maps were established in 1972 and as subsequently amended in 1983.

- (B) The Planning Director, or its designee, will review the application and make a recommendation if the use lawfully existed at the time of a change in the official zoning maps or ordinances, and that the use complies with all other requirements to constitute a nonconforming use, with the initial decision to be made in a public hearing established under Section 152.771 after proper notice. An application for verification of nonconforming use was submitted to the County Planning Department on April 19, 2022. Staff has reviewed the application and accepted it as complete. A public hearing will be held before the Umatilla County Planning Commission (designee) on Thursday, June 23, 2022. The Planning Commission will conduct the public hearing, take testimony and review the record to determine if the application permits verification of the use as nonconforming as required by the Umatilla County Development Code (UCDC). The applicant is providing evidence under UCDC Subsection (C)(2) below to substantiate approval of a verification of non-conforming use.
- (C) The application may be approved if the applicant proves either of the following:

 (1) The use lawfully existed at the time of a change in the official zoning maps or ordinances, and that the use has continued uninterrupted until the date of application, or;

 (2) If the presumption under Section 152.600 (D) is not rebutted, that the use continually existed for the ten year period immediately preceding the date of application, and that the use was first established prior to January 1, 1990.

In Aguilar v. Washington County, Land Use Board of Appeals (LUBA) No. 2004-193; A128583, LUBA makes clear that the law contemplates that an applicant who wishes to prove the existence of a non-conforming use must establish two predicates, namely, that a use continued uninterrupted for the specified period of time and that the use was lawful at the time a zoning ordinance or regulation went into effect, not one or the other, as provided in Section 152.600 (C).

A supplemental narrative provided by Janice Lohman and Vincent Vazza (applicants and owners) is included as an attachment. The narrative provides a timeline of the uses occurring on the subject property since it was first rented by Vazza Farms in 1981 and then purchased in 1992, as well as a description of the nature of the beekeeping (farm use) and the automotive/equipment repair business operating on the property.

The following presents excerpts of the narrative:

¹ Permitting history appears to indicate that the accessory farm building located on the subject property was legally established with land use approval, maintenance of personal farm equipment was lawful at the time the zoning ordinance went into effect.

PRELIMINARY FINDINGS AND CONCLUSIONS Vazza/Lohman Verification of Non-conforming Use Land Use Decision #LUD-285-22 Page 6 of 9

I started renting this property, which was then Rt. 3 Box 3536 (Now 80720 North Cabana Road) in 1981 from John Halladay. He added the building to the site in early 1982. Even prior to the building being added I ran my business out of this location and have continued to utilize this property and building since that time. My primary business, apiculture, located its home base here beginning in 1981 and we worked exclusively from that location until 2001. Our agriculture endeavor takes machinery, woodenware and additional equipment to support our business as well as land to manage the bees. We have also over the past years leased the ground for melons, corn and other test plots as well as a home for our bees and our growing colonies. All of our support equipment and machinery has been maintained in this building as well as other work done on specialized equipment for other businesses.

In 1995 I purchased another property in Umatilla County and moved a portion of my business to that new location for honey processing and bee work, BUT we have always maintained the shop at Cabana for the machinery repairs, crops grown and sometimes a home for our honeybees.

In December of 2007 Jim Abell and Gail Farler began renting the Cabana Property. Gail is our employee and has been for over 20 years and Jim worked for us as well over the years in the bees, but his love is keeping the machinery in top shape. I have included records of our payments to him for maintenance from 2009 to the current time to show that this has been a continuous relationship for the past 20 years. Also, I am attaching his rental records, beginning in 2008 and still renting to this day. I have all of the records if you would like to see the years between 2009 and 2019. I also included a few books of his records and he has every year from 2009 to today for invoicing work done on our equipment at this location.

This business has always been very mobile and migratory but we do require considerable attention to maintenance in a stationary location with skilled help. Please consider approving our use of the building on tax lot 5N293200010001. This building has been used by Vazza Farms, Inc and Jim Abell since 1982 in the same capacity.

Planning Staff asked for clarification on what type of businesses are occurring on the property and when those operations began. The applicants provided a supplemental response, an excerpt is provided below.

Jim Abell and Gale Farler have rented the house to live in since 2008. Tax Lot 1001 (the one being disputed) is also rented by Jim Abell and Gale Farler since 2008 and has a shop on it. This shop has been used as a repair shop since it was rented by Vincent Vazza in 1981 with Jim Abell as the mechanic, and continues in the same capacity since being rented by Jim Abell in 2008.

PRELIMINARY FINDINGS AND CONCLUSIONS Vazza/Lohman Verification of Non-conforming Use Land Use Decision #LUD-285-22 Page 7 of 9

Over the past 40 years many agricultural uses have been associated with the 6 acres [on] Tax Lot 1000. We have raised bees many of those years, as well as corn and watermelon crops raised on the six acres. Currently it is being rented by Nate Barak to raise corn for a Pioneer test plot.

Gail Farler has worked off and on for Vazza Farms over the past 25 years. She helps us raise honeybees. Jim Abell in the early years did both bee work and maintenance, but since 2000 concentrates on maintenance, equipment build, modify and repair for us as well as others.

The specialized equipment mentioned includes Forklift trailers for off road work, syrup systems for feeding bees (both mobile and stationary), truck bed modifications and some built from scratch, truck maintenance...heavy, medium and light weight and any modifications necessary to accommodate apiary work. These jobs are done for Vazza Farms as well as other apiaries, farms and other individuals. Jim Abell does outside work, both agricultural and automotive. We have always done outside work beginning in the 80's for our apiary as well as other apiaries, farms and individuals.

What we would encourage is that we can be allowed to continue our work there as it has been since 1981.

The letters, emails and supporting documents submitted by the applicant are included as attachments.

As stated earlier, the apiary and associated farm equipment repair is allowed outright as a farm use. Therefore, the only use requiring verification as a non-conforming use is the automotive/equipment repair business.

The Umatilla County Planning Commission finds the applicants provided that they began renting the property in 1981 and later acquired the property for both the apiary operation and the automotive/equipment repair business.

The Umatilla County Planning Commission finds in 1981, a commercial business required a Conditional Use Permit in the F-1 zone, provided the use met the standards for a Commercial Activity in Conjunction with Farm Use.

The Umatilla County Planning Commission finds the automotive/equipment repair business did not receive a Conditional Use Permit to operate as a Commercial Activity in Conjunction with Farm Use.

The Umatilla County Planning Commission finds the applicant fails to provide evidence that the automotive and equipment repair business was lawfully established prior to Umatilla County's 1972 Zoning Ordinance, and as amended by the 1983 Development Code, and therefore was not lawfully established.

PRELIMINARY FINDINGS AND CONCLUSIONS Vazza/Lohman Verification of Non-conforming Use Land Use Decision #LUD-285-22 Page 8 of 9

(D) If the applicant submits evidence providing the existence, continuity, nature and extent of the use for the 10 year period, a rebuttable presumption is created that the use, as proven, existed at the time the applicable zoning map, or ordinance was adopted and has continued uninterrupted until the date of application.

The Umatilla County Planning Commission finds although the applicant provided evidence of the existence and continuity of the automotive repair and equipment repair business for a 10-year period, as detailed above, the automotive repair and equipment repair business was not found to be lawfully established at the time the zoning maps were adopted in 1972 and amended in 1983.

The Umatilla County Planning Commission may find and conclude the commercial automotive repair and equipment repair business is **not** verified as a legal non-conforming use.

(E) In no event will the applicant be required to prove the existence, continuity, nature and extent of the use for a period exceeding 20 years immediately preceding the date of application. The Umatilla County Planning Commission finds the applicant has submitted evidence for a 10-year period, including additional supplemental information dating back to 1980. The applicant provided this in support of the application and was not asked to provide evidence from more than 20 years preceding the date of application. This criterion is not applicable.

(F) Conditions may be imposed under Section 152.776 on the non-conforming use to the extent provided by this Umatilla County Development Code and Oregon State law. If conditions may not be imposed under state law, this Section 152.600 shall be deemed void and revoked. (Ord. 2000-04, passed July 26, 2000). The Umatilla County Planning Commission may impose conditions of approval.

28. <u>DECISION:</u>

PRELIMINARY FINDINGS AND CONCLUSIONS Vazza/Lohman Verification of Non-conforming Use Land Use Decision #LUD-285-22 Page 9 of 9

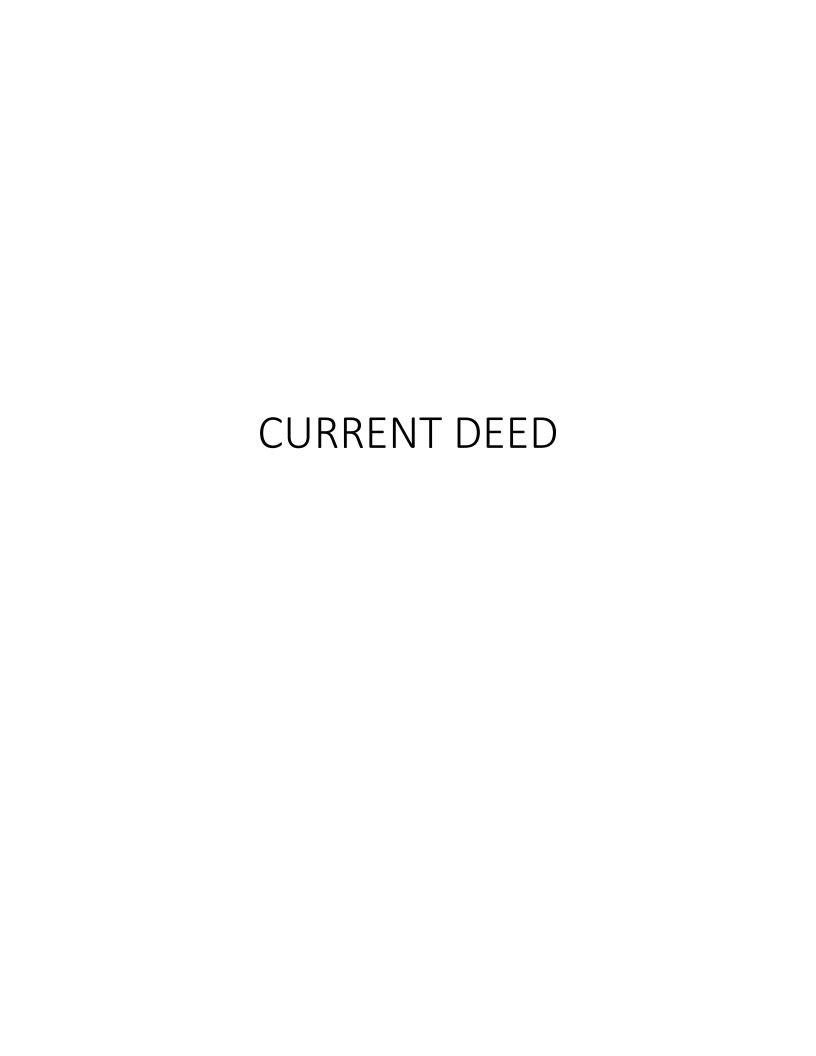
UMATILLA COUNTY PLANNING COMMISSION

Dated the	day of	, 20
Suni Danforth, P	lanning Commission	Chair

THIS DECISION BECOMES FINAL FIFTEEN DAYS AFTER MAILING THE FINAL DECISION UNLESS TIMELY APPEALED.

Attachments:

- Deed of the Subject Property
- Supplemental Narrative Describing Historical Use of Subject Property (provided by applicants)
- Letter of Support from Dennis Lovely (provided by applicants)
- Jim Abell Transaction Reports (provided by applicants)
- Rent Ledgers (provided by applicants)
- Repair Service Invoices (provided by applicants)
- DMV Title, dated July 6, 1982 (provided by applicants)
- Hermiston Herald Clippings, dated August 6, 1980 (provided by applicants)
- Kodak Slip with Address, Dated August 14 (provided by applicants)
- Site Plan (provided by applicants)
- Planning Staff Questions and Applicant Response, dated May 31, 2022
- Oregon Secretary of State Business Registry Information (obtained by County Planning)
- Farm Exemption Permits dated March and May 1982 (provided by County Planning)



 	REEL 227 PAGE 0467 WARRAN	NTY DEED 1992 001 29 ₽ 2: 32		
₽¥ >	KNOW ALL MEN BY THESE PRESENTS, That JO ALLADAY SR. TRUSTEE UNDER THAT CERTAIN	TRUST AGREEMENT DATED NOVEMBER 9, 1979		
<i>to</i> <u>V</u>	consideration of SIXTY FIVE THOUSAND (65,000 p. him paid by the Grantee s. herein INCENT C. VAZZA AND JANICE H. LOHMAN, NOT F SURVIVORSHIP	.00)********************************* does hereby grant, bargain, sell and convey unto AS TENANTS IN COMMON, BUT WITH THE RIGHT		
G Si	Frantee S the following described real property, situate in tate of Oregon, to wit: SEE LEGAL DESCRIPTION ATTACHED HERETO AND AX REFERENCE NO. 8-3 5N 29 32 1000,1001 &	BY THIS REFERENCE MADE A PART HEREOF"		
ב ב ב ב ב ב ב ב	To Have and to Hold the granted premises unto the said Grantee s, Ehe 1r Heirs and Assigns forever. And the Grantor does covenant that he is lawfully seized in fee simple of the above granted premises free from all encumbrances, THE ASSESSMENT ROLL AND THE TAX ROLL DISCLOSE THAT THE WITHIN DESCRIBED PREMISES WERE SPECIALLY ASSESSED AS FARM USE LAND. IF THE LAND BECOMES DISQUALIFIED FOR THE SPECIAL ASSESSMENT UNDER THE STATUTE. AN ADDITIONAL TAX. INTEREST AND PENALTIES THEREON MAY BE LEVIED FOR THE YEARS IN WHICH THE LAND WAS SUBJECT TO THE SPECIAL LAND USE ASSESSMENT. (AFFECTS TAX LOTS 1000 AND 1001). REGULATIONS OF THE HERMISTON IRRIGATION DISTRICT. THE RIGHTS OF THE PUBLIC IN ROADS AND HIGHWAYS. RIGHT OF WAY RECORDED MARCH 8, 1966. IN BOOK 283, PAGE 475. EASEMENT and that he will and his heirs, executors and administrators, shall warrant and forever defend the granted premises, against the lawful claims and demands of all persons, except as above stated. Witness my hand and seal this day of CHOOL, 1967. THIS INSTRUMENT WILL NOT ALLOW USE OF THE PROPERTY JOHN R. HALLADAY, SR, TRUSTEE			
L A T	HIS INSTRUMENT WILL NOT ALLOW USE OF THE PROPERTY DESCRIBED IN THIS INSTRUMENT IN VOLATION OF APPLICABLE AND USE LAWS AND REGULATIONS. BEFORE SIGNING OR CCEPTING THIS INSTRUMENT, THE PERSON ACQUIRING FEE ITLE TO THE PROPERTY SHOULD CHECK WITH THE PROPERTY SHOULD CHECK WITH THE PROPRIATE CITY OR COUNTY PLANNING DEPARTMENT TO FERIFY APPROVED USES.	John T. Haliadaysetustic (SEAL) (SEAL)		
u	STATE OF OREGON County of UMATILIA Ss. BE IT REMEMBERED, That on this 28 day of October , 19.92 , before me, the undersigned, a Notary Public in and for said County and State, personally appeared the within named			
n	ne that HE executed the same freely and volun	a and who executed the within instrument and acknowledged to tarily. The hand and affixed my official seal the day and year last above		
	OFFICIAL SEAL 1-7-11-F. E. COOPER 1-7-11-F. E. CO	Notary Public for Oreson. My Commission expires 06/16/96		
Ē	UNTIL A CHANGE IS REQUESTED, ALL TAX STATEMENTS SHALL BE SENT TO THE FOLLOWING ADDRESS:	STATE OF OREGON, COUNTY OF UMATILLA I Thomas L. Groat, County Clerk, certify that this instrument was received and recorded on 10-29-92 at 2:32 in the record of document code type DE-WD		
Ŗ	JINCENT C. VAZZA RT. 3 BOX 3537 FERMISTON, OR 97838 Return to:	Location R227-0467 Document number 92-176653 Fee 45.00		
-	JINCENT C. VAZZA	Thomas L. Groat		

ESCROW NO: 24396H

REEL 227 PAGE 0468

Ì

PAGE 2

RECORDED APRIL 7, 1977, IN REEL 17, PAGE 346. SAID EASEMENT WAS CORRECTED BY CORRECTIVE EASEMENT AGREEMENT RECORDED MARCH 7, 1980, IN REEL 62, PAGE 1529. EASEMENT RECORDED MARCH 7, 1980, IN REEL 62, PAGE 1514.(AFFECTS SOUTH 15 FEET OF TAX LOT 1005). EASEMENT RECORDED MARCH 7, 1980, IN REEL 62, PAGE 1517.(AFFECTS THE NORTH 15 FEET OF TAX LOT 1004 FOR BENEFIT OF TAX LOT 1000 AND 1001).

file No. 24396H Legal Description

REEL 227 PAGE 0469

170653

ŧ

TRACT I:

East Half of the Southeast Quarter of the Northwest Quarter of Section 32. lownship 5 North, Range 29, East of the Willamette Meridian. Umatilla County, Oregon;

EXCEPT the East 330 feet thereof; and

EXCEPT the South 528 feet thereof;

EXCEPT any and all water rights of way and roads.

TRACT II:

Beginning at the Southeast corner of the Southeast Quarter of the Northwest Quarter of Section 32, Township 5 North, Range 29; thence North along the East line thereof a distance of 330 feet to the Northeast corner of that tract of land conveyed to Hugh W. Burney, et ux, by Deed recorded in Book 244, Page 215 Deed Records; thence continuing North along said East line a distance of 990 feet to the Northeast corner of the Southeast Quarter of the Northwest Quarter and the true point of beginning; thence West along the North line of said Southeast Quarter of the Northwest Quarter; thence East and parallel with the North line of said Southeast Quarter of the Northwest Quarter 130 feet to a point; thence North and parallel with the East line of said Southeast Quarter of the Northwest Quarter; thence North and parallel with said East line 315 feet to the Northeast Corner of the Southeast Quarter of the Northwest Quarter of the Southeast Q

All being in the County of Umatilla and State of Oregon;

Excepting therefrom any and all water rights of way and roads.

TRACT III:

That portion of the Southeast Quarter of the Northwest Quarter of Section 32, Township 5 North, Range 29 East, of the Willamette Meridian, Umatilla County, Oregon, described as follows:

Beginning at the Southeast corner of said Southeast Quarter of the Northwest Quarter; thence North along the East line thereof a distance of 705 feet to the true point of beginning; thence continuing North along said East line a distance of 300 feet; thence West at right angles a distance of 200 feet; thence South and parallel with the East line of said Southeast Quarter of the Northwest Quarter, a distance of 300 feet to a point; thence East at right angles a distance of 200 feet to the true point of beginning;

EXCEPT any and all water rights of way and roads.

Together with casement, including the terms and provisions thereof, for ingress and egress, to John R. Halladay, Sr., Trustee under Trust Agreement dated November 9, 1979, in Reel 62, Page 1525, Umatilla County Microfilm Records. (Affects the North 15 feet of Tax Lot 1004 for benefit of Tax Lot 1000 and 1001)



April 19, 2022

To the Umatilla County Planning Department

I am applying for a verification of non-conforming use for my property at 80720 North Cabana Road.

I moved to Hermiston, Oregon with my honey bee operation in 1980 because my dad lived nearby and I was interested in the area and I have included an interview in the newspaper from 1980.

I started renting this property, which was then Rt. 3 Box 3536 (Now 80720 North Cabana Road) in 1981 from John Halladay. He added the building to the site in early 1982. Even prior to the building being added I ran my business out of this location and have continued to utilize this property and building since that time. My primary business, apiculture, located its home base here beginning in 1981 and we worked exclusively from that location until 2001. Our agriculture endeavor takes machinery, woodenware and additional equipment to support our business as well as land to manage the bees. We have also over the past years leased the ground for melons, corn and other test plots as well as a home for our bees and our growing colonies. All of our support equipment and machinery has been maintained in this building as well as other work done on specialized equipment for other businesses.

In 1995 I purchased another property in Umatilla County and moved a portion of my business to that new location for honey processing and bee work, BUT we have always maintained the shop at Cabana for the machinery repairs, crops grown and sometimes a home for our honeybees.

In December of 2007 Jim Abell and Gail Farler began renting the Cabana Property. Gail is our employee and has been for over 20 years and Jim worked for us as well over the years in the bees, but his love is keeping the machinery in top shape. I have included records of our payments to him for maintenance from 2009 to the current time to show that this has been a continuous relationship for the past 20 years. Also I am attaching his rental records, beginning in 2008 and still renting to this day. I have all of the records if you would like to see the years between 2009 and 2019. I also included a few books of his records and he has every year from 2009 to today for invoicing work done on our equipment at this location.

This business has always been very mobile and migratory but we do require considerable attention to maintenance in a stationary location with skilled help.

Our neighbor, Dennis Lovely, has resided in this neighborhood since the 70's. He knew John Halladay well because they both worked for Union Pacific for years and has known me since I moved into this location in 1981. He is happy to discuss this with you if you would like to talk with him.

It has been very difficult to find documents from the early 1980's but I included a film envelope from my early days with the Rt 3 address on it. There is also a vehicle title dated 1982 with the Cabana address to show that we have been at this location since that date.

Please consider approving our use of the building on tax lot 5N293200010001. This building has been used by Vazza Farms, Inc and Jim Abell since 1982 in the same capacity.

Sincerely,

Jan Lohman and Vincent Vazza

RECEIVED

APR 19 2022

UMATILLA COUNTY
PLANNING DEPARTMENT

DENNIS LOVELY LETTER

April 15, 2022

My name is Dennis Lovely and I live at 32755 West Columbia Lane in Hermiston, Oregon

Vincent Vazza has been my neighbor for many years. He has operated his beekeeping business from his North Cabana property since at least 1982 that I am aware of, which included living in the house on the Cabana property, raising honey bees and working on machinery.

Dennis Lovely

RECEIVED

APR 1.9 2022

UMATILLA COUNTY
PLANNING DEPARTMENT



Vazza Farms, Inc. **Find Report**

All Transactions

Shows Jim Abell has been working on Equipment there since 1997 with

	Туре	Date	Num	Name	Men	the	problem o
	Ob a al-	0.1 (0.0 (0.0 0.0	0.4001			NO	Droblem a
	Check	01/26/2022	2199h	Jim Abell			1
	Check Check	01/05/2022	2199h	Jim Abell			
	Check	01/05/2022 12/16/2021	2200h 2198h	Jim Abell Jim Abell			
	Check	12/12/2021	2198h	Jim Abell			
	Check	05/15/2021	2195h	Jim Abell			
	Check	04/30/2021	2194h	Jim Abell			
	Check	02/15/2021	2190h	Jim Abell			
	Check	01/28/2021	2186h	Jim Abell			
	Check	11/19/2020	2197h	Jim Abell			
	Check	10/20/2020	2195H	Jim Abell			
	Check	10/20/2020	2194H	Jim Abell	Lost Lake		
	Check	06/19/2020	2185H	Jim Abell			
	Check	04/16/2020	2184	Jim Abell	Forklift rep		Dank VI Lastelli Ule
	Check	01/26/2020	2178h	Jim Abell	Forklift rep		Bank of Eastern Ore
	Check Check	12/31/2019	2177h	Jim Abell	Forklift rep		Bank of Eastern Ore
	Check Check	12/20/2019 10/25/2019	2190h 2187h	Jim Abell	Forklift rep		Bank of Eastern Ore.
	Check	10/06/2019	218711 2174h	Jim Abell Jim Abell	Forklift rep		Bank of Eastern Ore
	Check	07/21/2019	217411 2172h	Jim Abell	Forklift rep		Bank of Eastern Ore Bank of Eastern Ore
	Check	06/04/2019	217211 2171h	Jim Abell	Forklift rep	all	Bank of Eastern Ore
	Check	04/08/2019	2170h	Jim Abell			Bank of Eastern Ore
	Check	02/08/2019	2185h	Jim Abell			Bank of Eastern Ore
	Check	01/28/2019	2184h	Jim Abell			Bank of Eastern Ore
	Check	12/28/2018	2181h	Jim Abell	Wiring for	F8	Bank of Eastern Ore
(Check	12/12/2018	2178h	Jim Abell	Painted Su		Bank of Eastern Ore
(Check	10/29/2018	2164h	Jim Abell	Painted Su		Bank of Eastern Ore
(Check	09/21/2018	2176h	Jim Abell	Painted Su		Bank of Eastern Ore
(Check	07/28/2018	2149H	Jim Abell			Bank of Eastern Ore
	Check	07/14/2018	2148H	Jim Abell			Bank of Eastern Ore
	Check	06/28/2018	2144H	Jim Abell			Bank of Eastern Ore
	Check	06/18/2018	2144h	Jim Abell	_		Bank of Eastern Ore
	Check	05/31/2018	2155h	Jim Abell	Borrowed L	.os	Bank of Eastern Ore
	Check	04/21/2018	2151h	Jim Abell			Bank of Eastern Ore
	Check Check	04/10/2018	2126h	Jim Abell			Bank of Eastern Ore
	Check	11/08/2017 01/27/2017	5871 2112H	Jim Abell Jim Abell			Bank of Eastern Ore
	Check	12/13/2016	211211 2128h	Jim Abell			Bank of Eastern Ore Bank of Eastern Ore
	Check	04/14/2016	3948h	Jim Abell			V. Vazza Farms,
	Check	04/06/2016	3947h	Jim Abell			V. Vazza Farms,
	Check	01/17/2016	3944h	Jim Abell			V. Vazza Farms,
(Check	12/17/2015	3940h	Jim Abell			V. Vazza Farms,
(Check	11/05/2015	9301	Jim Abell			V. Vazza Farms,
	Check	08/14/2015	9201	Jim Abell			V. Vazza Farms,
(Check	12/19/2014	8906	Jim Abell			V. Vazza Farms,
	Check	05/21/2014	3849h	Jim Abell			V. Vazza Farms,
	Check	04/30/2014	3848H	Jim Abell			V. Vazza Farms,
	Check	04/03/2014	3904h	Jim Abell			V. Vazza Farms,
	Check	01/27/2014	3845h	Jim Abell			V. Vazza Farms,
	Check Check	12/13/2013	8444	Jim Abell			V. Vazza Farms,
	Check	07/12/2013 04/29/2013	3838H 3864H	Jim Abell Jim Abell			V, Vazza Farms,
	Check	04/29/2013	3856h	Jim Abell			V. Vazza Farms, V. Vazza Farms,
	Check	12/17/2012	3854H	Jim Abell			V. Vazza Farms,
	Check	07/20/2012	3898h	Jim Abell			V. Vazza Farms,
	Check	05/22/2012	3896h	Jim Abell			V. Vazza Farms,
	Check	04/09/2012	3824h	Jim Abell			V. Vazza Farms,
C	Check	04/06/2012	3895h	Jim Abell			V. Vazza Farms,
	Check	02/20/2012	3820h	Jim Abell			V. Vazza Farms,
C	Check	01/28/2012	3893H	Jim Abell			V. Vazza Farms,
	Check	12/29/2011	3887H	Jim Abell			V. Vazza Farms,
	Check	10/07/2011	7451	Jim Abell			V. Vazza Farms,
	Check	09/02/2011	3800h	Jim Abell			V. Vazza Farms,
_	Check	05/13/2011	3799h	Jim Abell			V. Vazza Farms,
	Check	02/22/2011	3798	Jim Abell			V. Vazza Farms,
	Check	01/23/2011	3796h	Jim Abell			V. Vazza Farms,
C	Check	01/22/2011	3795h	Jim Abell			V. Vazza Farms,

Vazza Farms, Inc. Find Report All Transactions

Clr	Split	Amount	Balance
	Machine T15	-1,150.00	-1,150.00
	Machine T14	-150.00	-1,300.00
	Machine F8 -SPLIT-	-1,500.00	-2,800.00
Х	-SPLIT-	-2,900.00 -3,200.00	-5,700.00 -8,900.00
X	Machine T15	-837.00	-9,737.00
X	Machine F8	-175.00	-9,912.00
X	-SPLIT- Machine T15	-965.00 -470.00	-10,877.00 -11,347.00
X	-SPLIT-	-1,237.00	-12,584.00
Х	Machine T15	-225.00	-12,809,00
X	Machine SupplSPLIT-	-2,590.00 -350.00	-15,399.00 -15,749.00
x	Machine F8	-750.00	-16,499.00
Х	Machine Suppl	-112.00	-16,611.00
X X	Machine F8	-1,696.00	-18,307.00
x	Machine T4 Machine F8	-675.00 -750.00	-18,982.00 -19,732.00
X	-SPLIT-	-499.00	-20,231.00
Х	Lost Lake Exp	-1,975.00	-22,206.00
X	Machine T4 Machine F8	-236.00 -325.00	-22,442.00 -22,767.00
x	Machine T4	-200.00	-22,767.00
Х	-SPLIT-	-900.00	-23,867.00
X	Machine F8	-1,616.00	-25,483.00
X X	Machine F8 -SPLIT-	-2,424.00 -225.00	-27,907.00 -28,132.00
X	Feeding Syste	-150.00	-28,282.00
Х	Repairs/Maint	-110.00	-28,392.00
X	Machine F8 -SPLIT-	-1,940.00 837.00	-30,332.00
x	Machine F8	-837,00 -625.00	-31,169.00 -31,794.00
X	Equip-Rent	-520.00	-32,314.00
X	Equip-Rent	-250.00	-32,564.00
x	-SPLIT- -SPLIT-	-625.00 -1,119.00	-33,189.00 -34,308.00
X	-SPLIT-	-302.00	-34,610.00
Х	-SPLIT-	-4,955.00	-39,565.00
X X	-SPLIT- -SPLIT-	-719.00 -1,226.00	-40,284.00 -41,510.00
x	Machine F6	-404.00	-41,914.00
Х	-SPLIT-	-2,977.00	-44,891.00
X X	-SPLIT- -SPLIT-	-1,542.00 3 630.00	-46,433.00
x	-SPLIT-	-3,639.00 -5,666.00	-50,072.00 -55,738.00
Х	-SPLIT-	-495.00	-56,233.00
X X	-SPLIT- -SPLIT-	-472.00 -704.00	-56,705.00
x	-SPLIT-	-794.00 -1,972.00	-57,499.00 -59,471.00
Х	-SPLIT-	-4,428.00	-63,899.00
X	-SPLIT-	-524.00	-64,423.00
X	Machine Supply -SPLIT-	-763.00 -719.00	-65,186.00 -65,905.00
Х	-SPLIT-	-5,308.00	-71,213.00
Х	Machine T6	-480.00	-71,693.00
X	-SPLIT- Machine F6	-734.00 310.00	-72,427.00
x	-SPLIT-	-210.00 -360.00	-72,637.00 -72,997.00
Х	-SPLIT-	-664.00	-73,661.00
X X	-SPLIT- -SPLIT-	-2,355.00	-76,016.00 -70,483.00
X	Machine T6	-3,466.00 -22.44	-79,482.00 -79,504.44
Х	-SPLIT-	-1,292.00	-80,796.44
X	Machine T4	-455.00	-81,251.44
X X	-SPLIT- -SPLIT-	-1,413.00 -925.00	-82,664.44 -83,589.44
x	Machine Suppl	-1,450.00	-85,039.44

Vazza Farms, Inc. Find Report All Transactions

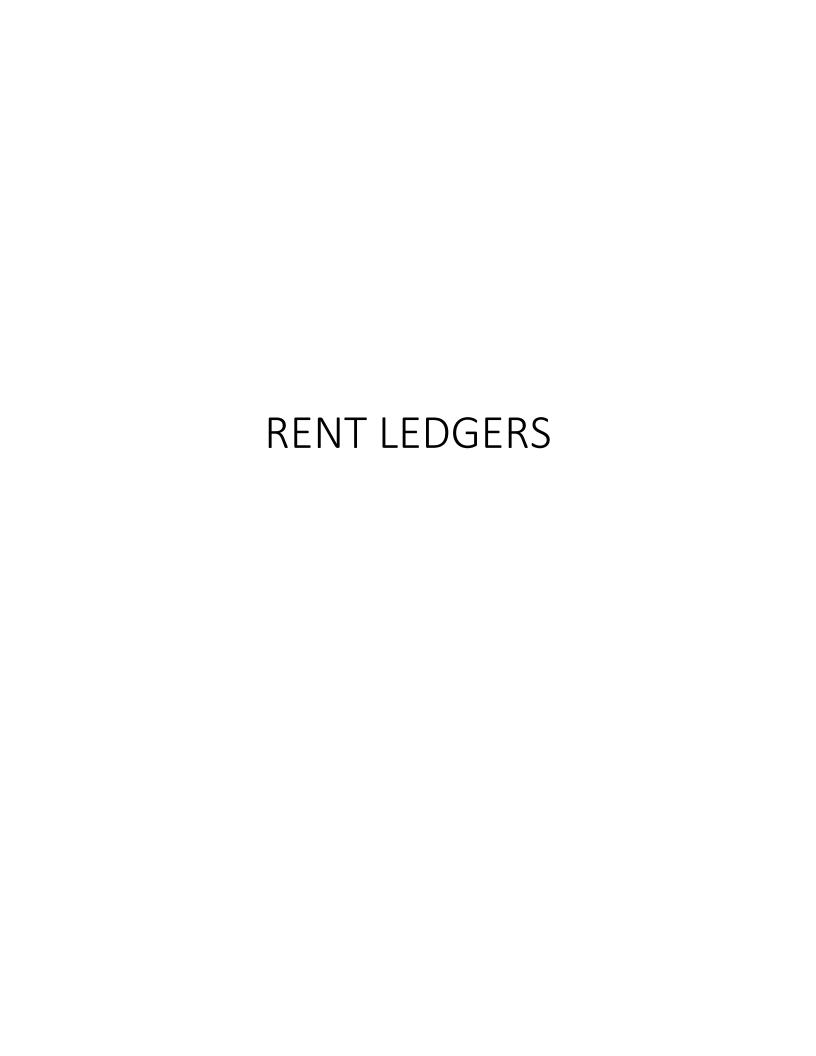
Туре	Date	Num	Name	Memo	Account	Class
Check	12/29/2010	3790H	Jim Abell		V. Vazza Farms,	
Check	12/28/2010	3787H	Jim Abell		V. Vazza Farms	
Check	12/20/2010	3791h	Jim Abell		V. Vazza Farms.	
Check	01/22/2010	6692	Jim Abell		V. Vazza Farms,	
Check	12/30/2009	6634	Jim Abell		V. Vazza Farms	
Check	12/30/2009	6635	Jim Abell		V. Vazza Farms,	
Check	05/11/2009	3753H	Jim Abell		V. Vazza Farms,	
Check	04/06/2009	3751H	Jim Abell		V. Vazza Farms,	
Check	02/20/2009		Jim Abell		V. Vazza Farms,	
Check	01/15/2009	3737H	Jim Abell		V. Vazza Farms,	
Check	01/11/2009	3736h	Jim Abell		V. Vazza Farms,	
Check	12/26/2008	3733H	Jim Abell		V. Vazza Farms,	
Check	12/15/2008	3731h	Jim Abell		V. Vazza Farms,	
Check	12/14/2008	3730h	Jim Abell		V. Vazza Farms,	
Check	11/10/2008	6125	Jim Abell		V. Vazza Farms,	
Check	10/05/2008	3687H	Jim Abell		V. Vazza Farms,	
Check	09/18/2008	3727	Jim Abell		V. Vazza Farms,	
Check	08/08/2008	3725H	Jim Abell		V. Vazza Farms,	
Check	08/06/2008	3724H	Jim Abell		V. Vazza Farms,	
Check	08/03/2008	3723H	Jim Abell		V _∞ Vazza Farms,	
Check	06/20/2008	3721H	Jim Abell		V. Vazza Farms,	
Check	05/10/2008	3720H	Jim Abell		V. Vazza Farms,	
Check	04/21/2008		Jim Abell		V. Vazza Farms,	
Check	04/10/2008	3716h	Jim Abell		V. Vazza Farms,	
Check	01/17/2008	3715H	Jim Abell		V. Vazza Farms,	
Check	01/12/2008	3713H	Jim Abell		V. Vazza Farms,	
Check	12/29/2007	3711H	Jim Abell		V. Vazza Farms,	
Check	12/29/2007	3712H	Jim Abell		V⊬Vazza Farms,	
Check	12/25/2007	3706H	Jim Abell		V. Vazza Farms,	
Check	11/26/2007	3704H	Jim Abell		V. Vazza Farms,	
Check	11/21/2007	3702H	Jim Abell	e e	V. Vazza Farms,	
Check	11/21/2007	3703H	Jim Abell		V. Vazza Farms,	
Check	11/16/2007	3701H	Jim Abell		V. Vazza Farms,	
Check	09/16/2006	3637H	Jim Abell		V. Vazza Farms,	
Check	08/26/2006	3624H	Jim Abell		V. Vazza Farms,	
Check	08/20/2006	3620	Jim Abell		V. Vazza Farms,	
Check	08/01/1997	3150	Jim Abell		V. Vazza Farms,	

Total

Accrual Basis

Vazza Farms, Inc. Find Report All Transactions

Clr	Split	Amount	Balance
Х	Machine Suppl	-175.00	-85,214,44
Χ	Machine Suppl	-280.00	-85,494.44
Χ	-SPLIT-	-4,353.00	-89,847.44
Χ	-SPLIT-	-472.00	-90,319.44
Χ	-SPLIT-	-3,000.00	-93,319.44
Х	Machine Supply	-2,281,29	-95,600.73
Х	Machine Supply	-157.00	-95,757.73
Х	-SPLIT-	-245.00	-96,002.73
Х	-SPLIT-	-250.00	-96,252.73
Χ	-SPLIT-	-560.00	-96,812.73
Χ	Machine F7	-297.50	-97,110.23
Χ	-SPLIT-	-1,050.00	-98,160.23
Х	-SPLIT-	-68_00	-98,228,23
Χ	-SPLIT-	-745.00	-98,973.23
Х	-SPLIT-	-1,440.00	-100,413.23
Х	Trailer Labor	-673,64	-101,086.87
Χ	-SPLIT-	-717.50	-101,804,37
Х	Machine T4	-297.00	-102,101.37
X	-SPLIT-	-140.00	-102,241.37
X	-SPLIT-	-227.50	-102,468.87
X	Machine F7	-489.00	-102,957.87
Х	-SPLIT-	-840.00	-103,797.87
Х	Machine F6	-211.00	-104,008.87
Х	-SPLIT-	-940.00	-104,948.87
Х	-SPLIT-	-464.00	-105,412.87
Х	Machine T4	-700.00	-106,112.87
X	Machine T7	-346.00	-106,458,87
X	Machine T6	-238.00	-106,696.87
X	Machine F6	-520.00	-107,216.87
X	Feeding Syste	-610.00	-107,826.87
X	Trailer Materials	-2,400.00	-110,226.87
Х	-SPLIT-	-1,820,50	-112,047.37
X	Machine F7	-1,520.00	-113,567.37
X	-SPLIT-	-613.13	-114,180.50
X	Machine T4	-600,00	-114,780.50
X	Shop Supplies	-62.00	-114,842.50
Х	Shop Supplies	-50.00	-114,892.50
		-114,892.50	-114,892.50



K	ent expense	- WINTY	Well; CAIL VEDOHT		MUN		
1 DOOS	שווען	Amount	Check#		16/19	Jan/Feb (848912)	160000
lak !	Plu/e 1	800	185231319		2717	NULYAPI(85717)	ILLC
IEC	19/90/01	eco"	16272137	3	14/19	Nay a Juke	1600
Marker	1/10/48	300°C	1852-31-350	ره)	11/19	July August	Kocco
Apicit	16/08	%∞ <u>°</u>	185231362	, ,	13,11	isepl crains.	NULC!
Macy	4/21/08	800	100052082	i,	15/14	Noc 12: c	16000
June.	5/12/016	800°	100052118			l. power	7
1 July	6/13/08	80000	100052147)(040		
Muq	7/13/08	&co ^{cc}	1000 52180	13/1-	1/1	hu/feb 931348	KCCCC
wet.	8/13/08	80000	296821	∂/ə	0	Mar/apr	1600
CXIT	8/21/08	800 ₀	298573	7/1	5	May June	160000
Nev	10/09/08	800°0	306673	6/2		July Aug	1610CC
Lec	11/14/08	80000	310597	Q)/	15	Sept Oct	Kalo
Jan	12/15/08	80000	314667	10/3	0	Na, Dec	1600
Feb	1/09/09	800^{α}	317073	1/2	0/21	Jan-Apr	3300
maic	3/31/01	8000	324777	410	1/21	Nay, June	1600
	4/08/07	80000	327565	60	1/21	July Aug	1600
May	5/14/09		33280		' = =	0 1 1	\$13
June	6/12/09	800° 3	33670LUP	Abo	11 & Four	ter	TIME
Jely	7/08/09	800° 3	SPIT43	8			20
+Aug	ā	Pg					

		Abill /F	
			th Cabana
	1/01/9021	I Jan, Feb, Mar, Apr	, 3900 ⁰⁰
	4/01/2021	May, June	1600 00
	6/30/21	July, Aug Sept Out	1600000
	7/30/21	Sept, Out	160000
	W-4/21	New, Dec	16000
=	26.32		
	1-4-32 b	n-April	3300,00
7	4-13/22 May-Jun		1610.00
=			
4			
			503
			- wif



6/29/09		INVO	ICE
SOLD TO: SHIPPEI THERE INVOICE ADDRESS ADDRESS CITY, STATE ZIP CITY, STATE ZIP	e boo	les showing a	now m
CUSTOMER'S ORDER SALESPERSON TERMS VIA THEM THUSING THE TOTAL TOTAL THE THEMS THE THEMS THE THEMS THE THEMS THE THEMS THE THE THE THEMS THE THEMS THE THEMS THE THEMS THE THEMS THE THEMS THE	10 -	- he r	ras
Doich Service or Lubie: Change oil. Jook over; tighten angine side 60/15 20		70 c	0
Repair Broken wire bahind mast act		-	Can
bottom of body for Red light 1,5		SZ	50
had to Replace Gattery, Right at		35	
Check Park Brake on forklift. I		14.7	
called A+O. They said goy cotting wist on tooth size.			201
They sending replacement great + Perul Kit, Vinfer warranty		97	
29			

INVOICE SOLD TO: ADDRESS CITY, STATE, ZIP CITY, STATE, ZIP CUSTOMER'S ORDER SALESPERSON VIA F.O.B. DATE TERMS Floforklift + trailer Service: change oil + filter, change both fuel Filters, clean airfilter grease I boxes, I lignite, l'Éngine bolts tighten fan belt Steam Clean 3:5hr Put bolt + bushing in to stopseat sliding, 5 grand at Jolenoid Poll off Scale Repair Radio Anterna + adjust

7/10/0	a	INVOICE
SOLD TO: Varra Faras	SHIPPED TO: ADDRESS	F
CITY, STATE, ZIP	CITY, STATE, ZIP	
CUSTOMER'S ORDER SALESPERSON TERMS THE FL 80 Freight lives	VIA F.O.B.	DATE
Gerviller charge oil + filter, cl		
V. Jone Air	check boxes	105 06
Replace + Paint left windshis	eld trum 2.5	8750
Replace left done light	20	35 00
Lube Pac Broke	15	1750
Rub o + Aood Screte	hes 2.5	8750
	Alex .	422 50
	Vote	75270
	8	
31		

SOLD TO:		SHIPPED TO:			
ADDRESS	lazza Forms	ADDRESS			
CITY, STATE, ZIP		CITY, STATE, ZIP			
CUSTOMER'S ORDER	SALESPERSON TERMS VIA	F.O.B.	DAT	15/o	۶
Swinger	Service + Lube a change oil + -	Falter		7 8	
	grease, Vbexes, check 1	g hute,		3	
	I lights, clean thir filte	mdean	2,5	87	,50
p. Str.		A		Ø_	
		Total		87	>0
	44	SE-14 .			
	Ais	L rent tour			
		S.C.		78	
				779	-02
0	32				-

- Avenue	PED TO:			
SOLD TO: Vazza Farma ADDA	RESS			
ADDRESS	STATE, ZIP			
CITY, STATE, ZIP	F.O.B.	DATE		
CUSTOMER'S ORDER SALESPERSON TEMPOS		1	18/11	
The 2002 CMC Somma Service: Charge oil + Filter,	Cheraco			(c)
Service's Charge of I ter	0			_
Inel filter, Clear A. F. Iter,				
Grease, & Boxes, Jan 12 ti	100			
			2	
Checked Window Wiring in 1sf +	tron			
door.				
S'rapped Plastic Piece Back	- J- Sect			
5.71				
1. 1. 1. 1. 11. 15 8000	40			
adjust left headlight down		3,0		
notch other				
	10	tal	105.	00
	110	•		
			L Mark	21
33				

SOLD TO:	azza Farro	PPED TO:					
ADDRESS	ADI	DRESS				-	
CITY, STATE, ZIP	СП	Y, STATE, ZIP					
CUSTOMER'S ORDER	R SALESPERSON TERMS VIA	F,O.B.		DATE	ufis	3	
X	Rewire complete Light Wiring	é					
	Install separate fose + Rela						
	for All light Power				82.		
	- Install All New lights					18	
X	- Report Back up Alarm throught	ogghe				200	
	Install All New woring + Function &						
	- Solder All connections		351	nv	1225	00	-
× .		t.					
K.	Cut floor plate down 'b' to g	et			144		
	for Reverse; wild in ceter not for	or Boit	2	10	70	00	
X	Repair-Replace hand Brake Leve	r radjust	2	٥,.	70	OD	
			·		105		
X	Service + Lube: Both fulfilters, Cle	er, change					
	grease, V boxes		2	0	70	O	-
	4	stal 20	bor	(1435	00	
	Liscense Plate Light for To				15	00	
	34	Tar.			1450	00	

SOLD TO:	Varra Fams Inc. SHIPPED TO:			60	
ADDRESS	ADDRESS				
CITY, STATE, Z	IP CITY, STATE, ZIP				
CUSTOMER'S	ORDER SALESPERSON TERMS VIA F.O.	В.	DATE	er de	2 3 30
FL80	Freighther		1	22/1	1
	Service Lube: Change oil +f. Iter, change		(1	
	foel + water f. Hard, clean alofilter				
	Grease, Vall boses, Vair intires				
	Jervice Arr Dryer Contrige	,		205	00
	Jan	- 6	0	20)	
	0 0 2 1 11				
	Remove Par Brah Clear out combon		-	175	
	+ Lubricate	>	, 0	1 />	00
	Change Main Brake Value Fire wel	4	10	140	Oc
	Change Park Varle + Replace				
	Various Bolbsin Dash				
	Rythue Headlight Switch	1 6	2	205	00
	Install New Wire from misson switch				
	through door a				
	8 4				
	Replace Air Love Right 850-t	1	,	35	೦೨
	700 700	1,0			

SOLD TO: SHIPPED TO:		
ADDRESS ADDRESS		
CITY, STATE, ZIP		
CUSTOMER'S ORDER SALESPERSON TERMS VIA F.O.).B.	DATE
mix Tanks		1/28/11
Go out to Farm + wire in Batter	y	
+ Switch for new Pump	2,5	87 50
Remove old compressor from		
Mix Tank + Mount + fabricat		
Ner corpressor 1L	5,5	192.50
Was Corpi 63300		
		18000
		70
ZI OFF		
		794 =
		76 00
36		
		



DATE OF READING (IF DIFFERENT FROM LINES 1, 2, OR 3) DATE OF READING (IF DIFFERENT FROM LINES 1, 2, OR 3) DATE OF READING (IF DIFFERENT FROM LINES 1, 2, OR 3) DATE OF READING (IF DIFFERENT FROM LINES 1, 2, OR 3) DATE OF READING (IF DIFFERENT FROM LINES 1, 2, OR 3) DATE OF READING (IF DIFFERENT FROM LINES 1, 2, OR 3) DATE OF READING (IF DIFFERENT FROM LINES 1, 2, OR 3) DATE OF REPLACEMENT, IF IT HAS BEEN REPAIRED OR REPLACED, WAS NOT DAYS SET BACK, ALTERED, DISCONNECTED OR ALTERED FOR REPLACEMENT OF THE READING PRIOR TO SUCH SERVICE (IF NOT) IF THE ANSWER TO THE LAST QUESTION WAS 'NO,' A REPAIR / REPLACEMENT ODOMETER CERTIFICATION MUST BE ATTACHED (IF NOT) PREVIOUSLY SUBMITTED TO THE MOTOR VEHICLES DIVISION). GINATURE OF OWNER RELEASING INTEREST CERTIFYING ODOMETER REPORTS SIGN YOUR NAME EXACTLY AS IT APPEARS ABOVE) DATE OF RELEASE	V VAZZA FARMS INC RT 3 BOX 3536 HERMISTON OR 97838 AT THE TIME OF TRANSFER, I CERTIFY THAT THE ODOMETER READING WAS: DOMETER READING (NOT TENTHS) MILES MI	READING IS: OVER 99.99 ALTERED FOR SUCH SERVICE: BE ATTACHED
V VAZZA FARMS INC RT 3 BOX 3536 HERMISTON DR 97838 IT THE TIME OF TRANSFER, I CERTIFY THAT THE ODOMETER READING WAS: DOMETER READING NOT TENTER MILLOMETER DATE DATE DATE DEPORTED DATE DATE	V VAZZA FARMS INC RT 3 BOX 3536 HERMISTON DR 97838 IT THE TIME OF TRANSFER, I CERTIFY THAT THE ODOMETER READING WAS: DOMETER READING (NOT TENTHS) MILES DATE OF READING (IF DIFFERENT FROM TO THE BEST OF MY KNOWLEDGE THE READING ON THE PROPERTY OF THE LINES 1, 2, OR 3) TO THE BEST OF MY KNOWLEDGE THE ODOMETER READING WAS NOT WAS SET BACK, ALTERED, DISCONNECTED OR REPAIR OR REPEACEMENT. IF IT HAS BEEN REPAIRED OR REPLACED, WAS THE READING IDENTICAL TO THE READING PRIOR TO ST WEST ON IF THE ANSWER TO THE LAST QUESTION WAS "NO." A REPAIR REPLACEMENT ODOMETER CERTIFICATION MUST (IF NOT PREVIOUSLY SUBMITTED TO THE MOTOR VEHICLES DIVISION). MANATURE OF COMES RELEASING INTEREST CERTIFYING COOMETER READING (SIGN YOUR MANE EXACTLY AS IT APPEARS ABOVE) DATE OF COMES RELEASING INTEREST CERTIFYING COOMETER READING (SIGN YOUR MANE EXACTLY AS IT APPEARS ABOVE) DATE OF COMES RELEASING INTEREST CERTIFYING COOMETER READING (SIGN YOUR MANE EXACTLY AS IT APPEARS ABOVE) DATE OF COMES RELEASING INTEREST CERTIFYING COOMETER READING (SIGN YOUR MANE EXACTLY AS IT APPEARS ABOVE) DATE OF COMES RELEASING INTEREST CERTIFYING COOMETER READING (SIGN YOUR MANE EXACTLY AS IT APPEARS ABOVE) DATE OF COMES RELEASING INTEREST CERTIFYING COOMETER READING (SIGN YOUR MANE EXACTLY AS IT APPEARS ABOVE) DATE OF COMES RELEASING INTEREST CERTIFYING COOMETER READING (SIGN YOUR MANE EXACTLY AS IT APPEARS ABOVE) DATE OF COMES RELEASING INTEREST CERTIFYING COOMETER READING (SIGN YOUR MANE EXACTLY AS IT APPEARS ABOVE) DATE OF COMES RELEASING INTEREST CERTIFY IN GOOD TO THE COMES READING (SIGN YOUR MANE EXACTLY AS IT APPEARS ABOVE) DATE OF COMES RELEASING INTEREST CERTIFY IN GOOD TO THE COMES READING (SIGN YOUR MANE EXACTLY AS IT APPEARS ABOVE)	READING IS: OVER 99,9: ALTERED FOI SUCH SERVICE BE ATTACHEI
RT 3 BOX 3536 HERMISTON OR 97838 THE TIME OF TRANSFER, I CERTIFY THAT THE ODOMETER READING WAS: DOMETER READING (NOT TENTHS) MILES DATE OF READING (IF DIFFERENT FROM DATE OF INFAMELY DATE OF READING IS: DATE OF READING (IF DIFFERENT FROM DATE OF INFAMELY DATE OF READING IS: DATE OF READING (IF DIFFERENT FROM DATE OF INFAMELY DATE OF READING IS: DATE OF RELIGIOUS CONTROLLED OF THE READING OF REPARCE OF RELEASE OF REPARCE OF RELEASE OF REPARCE OF REPARCE OF REPARCE OF RELEASE OF REPARCE OF REPARCE OF RELEASE OF RELEASE OF REPARCE OF RELEASE OF REPARCE OF	RT 3 BOX 3536 HERMISTON OR 97838 THE TIME OF TRANSFER, I CERTIFY THAT THE ODOMETER READING WAS: DOMETER READING (NOT TENTHS) MILES LINES 1, 2, OR 3) DATE OF READING (IF DIFFERENT FROM DATULUM DIVIDING INTO ACTUAL NOT ACTUAL NOT ACTUAL NOT ACTUAL NOT ACTUAL NOT ACTUAL NOT ACTUAL SIT APPEARS ABOVE) TO THE BEST OF MY KNOWLEDGE THE ODOMETER READING DIVAS NOT DIVAS SET BACK, ALTERED, DISCONNECTED OR REPAIR OR REPLACEMENT, IF IT HAS BEEN REPAIRED OR REPLACED, WAS THE READING IDENTICAL TO THE READING PRIOR TO SI DIVIDING IN THE LAST QUESTION WAS "NO," A REPAIR / REPLACEMENT ODOMETER CERTIFICATION MUST (IF NOT PREVIOUSLY SUBMITTED TO THE MOTOR VEHICLES DIVISION). WANTURE OF CHARLES AND INTEREST CERTIFYING ODOMETER READING (SIGN YOUR MAKE EXACTLY AS IT APPEARS ABOVE) DATE OF THE TIME OF CHARLES AND INTEREST CERTIFYING CHARLES AND SIGN YOUR MAKE EXACTLY AS IT APPEARS ABOVE) DATE OF THE TIME OF CHARLES AND INTEREST CERTIFYING CHARLES AND SIGN YOUR MAKE EXACTLY AS IT APPEARS ABOVE) DATE OF THE TIME OF THE LAST QUESTION WAS THE PROPERTY OF THE LAST QUESTION OF THE LAST QUESTION OF THE PROPERTY OF	OVER 99,99 ALTERED FOR BUCH SERVICE BE ATTACHER
RT 3 BOX 3536 HERMISTON OR 97838 THE TIME OF TRANSFER, I CERTIFY THAT THE ODOMETER READING WAS: DATE OF READING (NOT TENTIS) DATE OF READING (IF DIFFERENT FROM ACTUAL NOT ACTUAL OVER 99.81 DATE OF READING (IF DIFFERENT FROM ACTUAL NOT ACTUAL OVER 99.81 DATE OF READING (IF DIFFERENT FROM ACTUAL NOT ACTUAL OVER 99.81 DATE OF READING (IF DIFFERENT FROM ACTUAL NOT ACTUAL OVER 99.81 DATE OF RELADING (IF DIFFERENT FROM ACTUAL NOT ACTUAL OVER 99.81 DATE OF RELADING (IF DIFFERENT FROM ACTUAL NOT ACTUAL NOT ACTUAL OVER 99.81 DATE OF RELADING (IF DIFFERENT FROM ACTUAL NOT ACTUAL OVER 99.81 DATE OF RELADING (IF DIFFERENT FROM ACTUAL NOT ACTUAL OVER 99.81 DATE OF RELADING (IF DIFFERENT FROM ACTUAL NOT ACTUAL NOT ACTUAL OVER 99.81 DATE OF RELADING (IF DIFFERENT FROM ACTUAL NOT ACTU	RT 3 BOX 3536 HERMISTON OR 97838 THE TIME OF TRANSFER, I CERTIFY THAT THE ODOMETER READING WAS: DOMETER READING (NOT TENTHS) MILES KILOMETERS DATE OF READING (IF DIFFERENT FROM ACTUAL NOT ACTUAL NOT ACTUAL TO THE BEST OF MY KNOWLEDGE THE ODOMETER READING WAS NOT WAS SET BACK, ALTERED, DISCONNECTED OR REPAIR OR REPLACEMENT. IF IT HAS BEEN REPAIRED OR REPLACED, WAS THE READING IDENTICAL TO THE READING PRIOR TO SI YES IN O. IF THE ANSWER TO THE LAST QUESTION WAS "NO," A REPAIR? REPLACEMENT ODOMETER CERTIFICATION MUST (IF NOT PREVIOUSLY SUBMITTED TO THE MOTOR VEHICLES DIVISION). GRATURE OF OWNER PRECESSING INTEREST CERTIFYING COOMETER READING (BIGN YOUR MANE EXACTLY AS IT APPEARS ABOVE) DATE OF THE TIME OF THE ACTUAL OF THE MOTOR VEHICLES DIVISION). GRATURE OF OWNER PRECESSING INTEREST CERTIFYING COOMETER READING (BIGN YOUR MANE EXACTLY AS IT APPEARS ABOVE) DATE OF THE TIME OF THE ACTUAL OF THE MOTOR VEHICLES DIVISION. GRATURE OF OWNER PRECESSING INTEREST CERTIFYING COOMETER READING (BIGN YOUR MANE EXACTLY AS IT APPEARS ABOVE) DATE OF THE TIME OF THE ACTUAL OF THE MOTOR VEHICLES DIVISION. GRATURE OF OWNER PRECESSING INTEREST CERTIFYING COOMETER READING (BIGN YOUR MANE EXACTLY AS IT APPEARS ABOVE) DATE OF THE TIME OF THE MOTOR VEHICLES DIVISION.	OVER 99,99 ALTERED FOR BUCH SERVICE BE ATTACHER
RT 3 BOX 3536 HERMISTON OR 97838 THE TIME OF TRANSFER, I CERTIFY THAT THE ODOMETER READING WAS: DOMETER READING (NOT TENTHS) MILES DATE OF READING (IF DIFFERENT FROM DATE OF INCIDING SILES 1.2. ON THE GEST OF MY KNOWLEDGE THE READING SILES 1.2. ON THE GEST OF MY KNOWLEDGE THE READING SILES 1.2. ON THE GEST OF MY KNOWLEDGE THE READING OF REPARCO OF REPAR	RT 3 BOX 3536 HERMISTON OR 97838 AT THE TIME OF TRANSFER, I CERTIFY THAT THE ODOMETER READING WAS: DOMETER READING (NOT TENTHS) MILES LINES 1, 2, OR 3) DATE OF READING (IF DIFFERENT FROM ITO THE BEST OF MY KNOWLEDGE THE RILINES 1, 2, OR 3) DATE OF READING (IF DIFFERENT FROM ITO THE BEST OF MY KNOWLEDGE THE RILINES 1, 2, OR 3) DATE OF READING (IF DIFFERENT FROM ITO THE BEST OF MY KNOWLEDGE THE RILINES 1, 2, OR 3) DATE OF READING (IF DIFFERENT FROM ITO THE BEST OF MY KNOWLEDGE THE RILINES 1, 2, OR 3) DATE OF READING (IF DIFFERENT FROM ITO THE BEST OF MY KNOWLEDGE THE READING (IN THE BE	OVER 99,99 ALTERED FOR BUCH SERVICE BE ATTACHER
RT 3 BOX 3536 HERMISTON OR 97838 THE TIME OF TRANSFER, I CERTIFY THAT THE ODOMETER READING WAS: DOMETER READING (NOT TENTHS) MILES DATE OF READING (IF DIFFERENT FROM DATE OF INCIDING SILES 1.2. ON THE GEST OF MY KNOWLEDGE THE READING SILES 1.2. ON THE GEST OF MY KNOWLEDGE THE READING SILES 1.2. ON THE GEST OF MY KNOWLEDGE THE READING OF REPARCO OF REPAR	RT 3 BOX 3536 HERMISTON OR 97838 AT THE TIME OF TRANSFER, I CERTIFY THAT THE ODOMETER READING WAS: DOMETER READING (NOT TENTHS) MILES LINES 1, 2, OR 3) DATE OF READING (IF DIFFERENT FROM ITO THE BEST OF MY KNOWLEDGE THE RILINES 1, 2, OR 3) DATE OF READING (IF DIFFERENT FROM ITO THE BEST OF MY KNOWLEDGE THE RILINES 1, 2, OR 3) DATE OF READING (IF DIFFERENT FROM ITO THE BEST OF MY KNOWLEDGE THE RILINES 1, 2, OR 3) DATE OF READING (IF DIFFERENT FROM ITO THE BEST OF MY KNOWLEDGE THE RILINES 1, 2, OR 3) DATE OF READING (IF DIFFERENT FROM ITO THE BEST OF MY KNOWLEDGE THE READING (IN THE BE	OVER 99,99 ALTERED FOR BUCH SERVICE BE ATTACHER
THE TIME OF TRANSFER, I CERTIFY THAT THE ODOMETER READING WAS: DOMETER READING (NOT TENTIS) MILES LINES 1.2. OF 3 MILES 1.2. OF 3	AT THE TIME OF TRANSFER, I CERTIFY THAT THE ODOMETER READING WAS: DOMETER READING (NOT TENTHS)	OVER 99,99 ALTERED FOR BUCH SERVICE BE ATTACHER
DOMETER READING (NOT TENTIFS) MILES MILES NEST 1, 2, 0R 3) MILES	DOMETER READING (NOT TENTHS) MILES MILES LINES 1, 2, OR 3)	OVER 99,99 ALTERED FOR BUCH SERVICE BE ATTACHER
TO THE BEST OF MY KNOWLEDGE THE DOOMETER READING II WAS NOT II WAS SET BACK, ALTERED, DISCONNECTED OR ALTERED FOR REPARA OR REPLACEMENT. IF IT HAS BEEN REPARED OR REPLACED, WAS THE READING IDENTICAL TO THE READING PRIOR TO SUCH SERVICE. IT SET IN IT THE ASSEMBLY TO THE LAST QUESTION WAS "NO." A REPARA? REPLACEMENT COMMETTER CERTIFICATION MUST BE ATTACHED (IF NOT PREVIOUSLY SUBMITTED TO THE MOTOR VEHICLES DIVISION). IN THE ANSWER PREVIOUSLY SUBMITTED TO THE MOTOR VEHICLES DIVISION. IN THE PREVIOUSLY SUBMITTED TO TH	☐ KILOMETERS ☐ KILOMETERS ☐	ALTERED FOR BUCH SERVICE BE ATTACHER
CONTROL OF THE ANSWER TO THE LAST QUESTION WAS 'NO," A REPAIR / REPLACEMENT ODOMETER CERTIFICATION MUST BE ATTACHED IN NOT PREVIOUSLY SUBMITTED TO THE MOTOR VEHICLES DIVISION). GENALURE OF COMPTRELESSING INVEREST CERTIFYING GOOMS TER REJOING GIGN YOUR NAME EXACTLY AS IT APPEARS ABOVE) DATE OF RELEASE ACTUAL PROPERTY OF COMPTREE STAND INTEREST (SIGN YOUR NAME EXACTLY AS IT APPEARS ABOVE) DATE OF RELEASE ACTUAL PROPERTY OF COMPTREE STAND INTEREST (SIGN YOUR NAME EXACTLY AS IT APPEARS ABOVE) DATE OF RELEASE ECURITY INTEREST HOLDER/LESSOR SCHARLING SCHARLING CASCAR PROPERTY OF COMPTREE STAND INTEREST (SIGN YOUR NAME EXACTLY AS IT APPEARS ABOVE) DATE OF RELEASE CLASCAR PROPERTY OF COMPTREE STAND INTEREST (SIGN YOUR NAME EXACTLY AS IT APPEARS ABOVE) DATE OF RELEASE COUNTY INTEREST HOLDER/LESSOR CLASCAR PROPERTY OF COMPTREE STAND INTEREST (SIGN YOUR NAME EXACTLY AS IT APPEARS ABOVE) SCHARLING SCHARLING SCHARLING SHOW IN Q VAZZA O CLASCAR PROPERTY OF COMPTREE STAND INTEREST (SIGN YOUR NAME EXACTLY AS IT APPEARS ABOVE) SCHARLING SCHARLING SCHARLING SHOW IN Q VAZZA O CLASCAR PROPERTY OF COMPTREE STAND INTEREST (SIGN YOUR NAME EXACTLY AS IT APPEARS ABOVE) DATE OF RELEASE COUNTY INTEREST HOLDER/LESSOR SCHARLING SCHARL	CI YES CI NO, IF THE ANSWER TO THE LAST QUESTION WAS "NO," A REPAIR / REPLACEMENT ODOMETER CERTIFICATION MUST (IF NOT PREVIOUSLY SUBMITTED TO THE MOTOR VEHICLES DIVISION). ACHIEVED FOR THE ASSING INTEREST CERTIFYING ODOMETER READING (SIGN YOUR MAKE EXACTLY AS IT APPEARS ABOVE) DATE: A COMMENT RELEASING INTEREST CERTIFYING ODOMETER READING (SIGN YOUR MAKE EXACTLY AS IT APPEARS ABOVE) DATE: A COMMENT RELEASING INTEREST CERTIFYING ODOMETER READING (SIGN YOUR MAKE EXACTLY AS IT APPEARS ABOVE) DATE: A COMMENT RELEASING INTEREST CERTIFYING ODOMETER READING (SIGN YOUR MAKE EXACTLY AS IT APPEARS ABOVE) DATE: A COMMENT RELEASING INTEREST CERTIFYING ODOMETER READING (SIGN YOUR MAKE EXACTLY AS IT APPEARS ABOVE) DATE: A COMMENT RELEASING INTEREST CERTIFYING ODOMETER READING (SIGN YOUR MAKE EXACTLY AS IT APPEARS ABOVE)	BÉ ATTACHE
ACHATURE OF OWNER/LESSEE RELEASING INTEREST (SIGN YOUR NAME EXACTLY AS IT APPEARS ABOVE) DATE OF RELEASE ACHATURE OF OWNER/LESSEE RELEASING INTEREST (SIGN YOUR NAME EXACTLY AS IT APPEARS ABOVE) DATE OF RELEASE CURITY INTEREST HOLDER/LESSOR SCHANTURE SCHANTURE SCHANTURE ACHATURE SCHANTURE ACHATURE ACHATURE SCHANTURE ACHATURE ACHATURE SCHANTURE ACHATURE ACHAT	X Laylitze Fullm 5 SIGNATURE OF COMMENTER STREET CERTIFYING COOMERS ABOVED TO THE PROPERTY AS IT APPEARS ABOVED DA X	ALE OF HELEASE
ACHATURE OF OWNER-LESSEE RELEASING INTEREST (SIGN YOUR NAME EXACTLY AS IT APPEARS ABOVE) LECURITY INTEREST HOLDER/LESSOR LACAST Van SCHONTURE SCHOOLING LACAST VAN Calcana projectly SCHOOLING Date when sold	Χ	ATE OF DELEASE
Showing Vazza o Showing Vazza o Cabana property Signature Date when sola Signature 1982,	Company of the Compan	
Heat CM East Van Showing Vazza o Calcana property SIGNATURE Date when sold Signature Date when sold	X	
Showing Vazza o Cabana property Sharure Date when sola X 25,4101	200MT INTEREST NOEDELV CESSON	
Showing Vazza o Cabana property Sharure Date when sola X 25,4101		
Showing Vazza o Cabana property Sharure Date when sola X 25,4101	. I I I I I I I I I I I I I I I I I I I	
Showing Vazza o Cabana property SIGNATURE Date when sola since 1982,	Hat King	
X 7/35-4/101 2		
X 7/35-4/101 2-32	Showing Vaz	CZA O
X 7/35-4/101 2	SIGNATURE LOOP POR CORANA Drois	erty
X 7/35-4/101 2	SIGNATURE:	1
EOR OFFICE USE ONLY NR 99105 592398	SIGNATURE Date when sold since 1982,)
FOR OFFICE USE ONLY NR 99105 592398	X 28-4401	
FOR OFFICE USE ONLY NR 99105 592398		
	FOR OFFICE USE ONLY NR 99105 592398	

HERMISTON HERALD NEWSPAPER CLIPPINGS

Beekeeper Stung More By People

By Julie Sobotta Staff Writer

The killer bee stories that blow the effect and power of bees out of proportion do much to alienate people about bees and the bee-Vazza. "People have a natural insect fear which makes them wonder why I do what I do," he said. Actually I get stung more by people than by bees."


Vince and Janeen Vazza have been beekeepers for eight years and brought their bees to the area so they could escape the competition of the beekeeping business in the Boise valley. "We came to an area not as good for making honey, but less crowded, as far as other beekeepers go," said Vince.

Having their home base in Hermiston for the past two years

that most beekeepers have to keep them at home," said Vince. "It's easy for us just to pick up and leave because we can go to-

The Vazzas take care of keeping industry, said Vincent placing the bees in orchards or fields, depending on what the farmer wants pollinated. Usually in February they move to northern California where the bees are used for pollinating almonds. Then, they move to The Dalles in early April to help pollinate the cherry crop. In late April the bees are moved to the upper Hood River valley for the pear and apple crop. And in June they're moved to Hermiston to help pollinate some watermelon fields and then to begin making honey.

Leasing their bees to farmers



Couple Disputes Killer Bee Image



Vince and Janeen Vazza enjoy the beekeeping business.

(Continued from page 21) on the weather and other vari-

For honeymaking purposes the bees are placed in different locations in the area where they have access to alfalfa and locust and olive trees. The bees fly around in about a one-and-a-half mile radius and "visit a lot of flowers," according to Vince. When the bees aren't making much honey in this area, the less productive colonies are moved where they can make honey off of the mint and sunflowers.

The Vazzas usually give honey to the owners of the land that is used for their bee yards.

ables.

"Making honey is not a guaranteed thing," said Vince. "Beekeeping is farming and in farming nothing is for sure." One of the reasons that the Vazzas got into beekeeping instead of farming crops is that in Vince's opinion, it's easier to build and increase as a beekeeper than to build and increase with land, farm machinery and other implements needed for the farming of

Actually, they got interested in bees from the beginning because they both loved honey so much. "We visited an old-time beekeeper and bought some hives to make our own honey," said Vince. "Then, we started working with other beekeepers and eventually migrated to northern California." The Vazzas ended up selling their farm in Fruitland and living out of their camper because they started moving so often.

Now the Vazzas operate between 500 to 1,000 colonies of

bees and they live in a bigger camper when they're on the

Other than expanding the business and the homestead, life goes on pretty much the same as it used to. Both Vince and Janeen work long hours every day with only a few breaks during slack periods of the year. "We haven't

had much time to enjoy the things around us because we're so busy," said Vince. The Vazzas have expanded their business enough this year that they have hired part-time help for the first

Skiing and hiking is something that the Vazzas sorely miss, but will do more of when they take up residence for part of next year in the Hood River valley.

"We're still in kind of a state of confusion," said Vince. "When we get more organized and more established we'll have more time to do those things."

drums, but would like to sell more retail in the local area. "Right now 90 percent of our honey goes to the cities," said get our own warehouse and sell it out of the front."

slowed in the last year, Vince believes that it parallels the whole economy. Wholesale honey draws around 50 cents a pound, while retail sells for \$1 a pound because of all the handling costs involved.

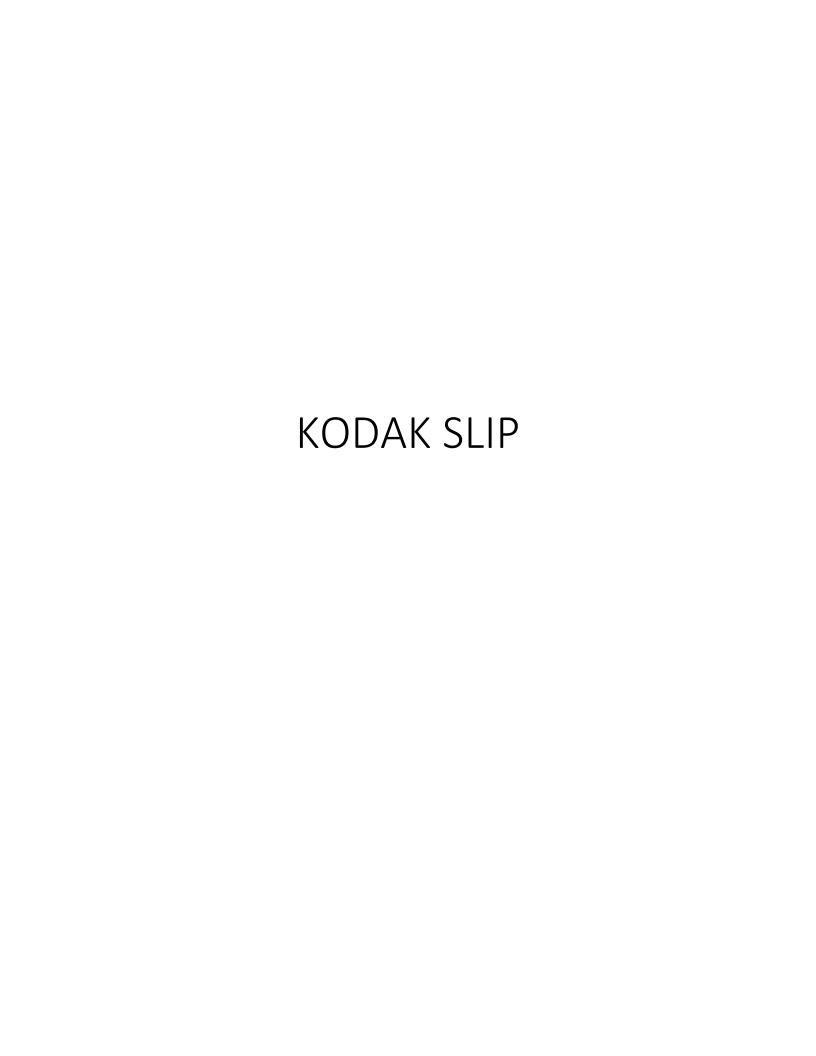
It's hard to count on profits for a particular year because "we can't predict how much honey the bees will make," said Vince. "Also, one year we're making \$50 a pound and the next year it's \$5 it if I didn't."

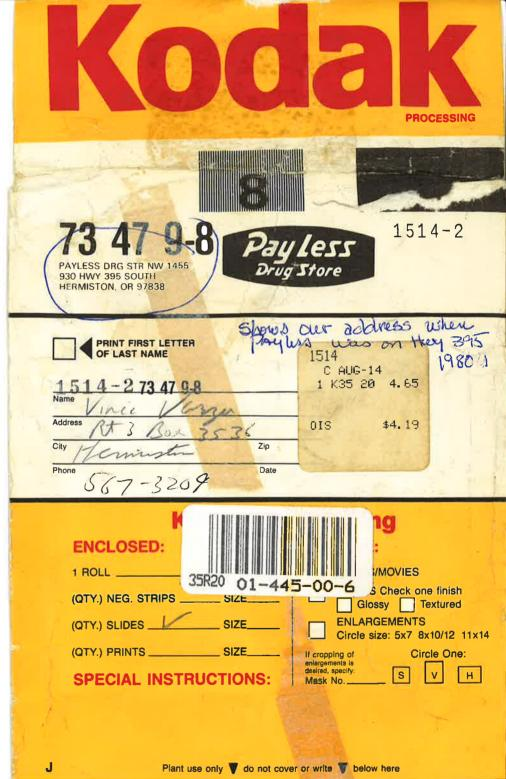
a pound." Vazza usually ends up figuring a four to five year average instead of annual profits.

An additional factor that affects the profit of the honey-making is the use of chemicals by Getting established is one of farmers at or near Vazza's bee the Vazza's biggest goals right yards. "Pesticides are terrifynow. They sell most of their ing," said Vince. "We have to honey wholesale in 55 gallon keep the communication going between the farmers and ourselves or we can lose a lot of bees in a short amount of time."

He adds that the farmers he Vince. "We want to eventually has dealt with this year have been very helpful. "Ninety-nine percent of the farmers are Although honey sales have fantastic to work with," Vince said. "To me the farmers are the basis of this country and deserve a lot of respect."

When Vince and Janeen were just starting in the business "we thought we could just go off and play with the bees." But, they've found that they deal with people more than with bees, so communication is important. "I like it though. I like what I'm doing," said Vince. "I wouldn't be doing



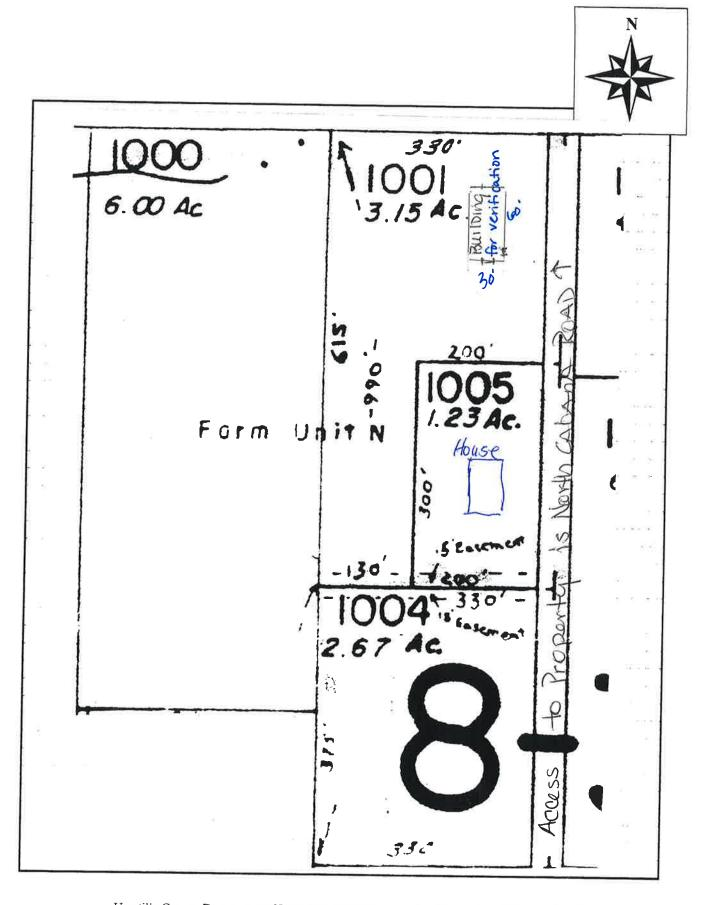


41

. - - -

5 1 4 2





Umatilla County Department of Land Use Planning, Land Use Request Application, page 8

Revision Date: February 4, 2022, HASHARED\Forms_Master\Application Form & Supplemental Packet Information\Application_Land Use Request_Feb 2022.doc

PLANNING STAFF QUESTIONS AND APPLICANTS' RESPONSE



Megan Davchevski <megan.davchevski@umatillacounty.gov>

Vazza and Lohman Verification of Non-Conforming

Megan Davchevski <megan.davchevski@umatillacounty.gov>

Thu, May 26, 2022 at 2:00 PM

To: Jan Lohman <jan.lohman55@gmail.com>

Cc: Robert Waldher <robert.waldher@umatillacounty.gov>, Gina Miller <qina.miller@umatillacounty.gov>

Hi Jan,

I've been working on the staff report for your verification of a non-conforming use request and would like some clarification from you. If you want to give me a call at 541-278-6246 to chat about it, that would be fine, but I think having a written response would be beneficial. I am in the office today and tomorrow.

As I mentioned in our earlier discussions, the burden of proof is placed on the applicant. Your letter provides that the apiary and apiary machine repairs have been established since 1982. In 1982 the property was zoned F-1, Exclusive Farm Use. Today, it is zoned Rural Residential, four-acre minimum.

The letter is a bit unclear about Jim Abell's and Gail Farler's roles with Vazza Farms and this property. I understand they rent the property from you, Gail is your employee, and it appears that Jim does equipment repairs for Vazza Farms on a contract. What work does Gail do for Vazza Farms? And for what purpose is the property being rented?

The letter also mentions "other work done on specialized equipment for other businesses". What other businesses, what type of equipment, and when did this commercial operation begin?

When we spoke in person, my understanding was that on this property, there is a beekeeping operation as well as maintenance of beekeeping equipment. Is that what is occurring today, and is wished to continue? Or, is there a commercial machine repair business that is occurring and is wished to continue?

I appreciate your time on this and your response.

Best,

Megan

[Quoted text hidden]

Hi Megan,

Vincent Vazza began renting the Cabana Property (Tax lots 1000 and 1001) from John Halliday in 1981. In 1990's Vincent Vazza and Janice Lohman purchased all three tax lots from John Halliday.

A house is on Tax Lot 1005 and Jim Abell and Gale Farler have rented the house to live in since 2008. Tax Lot 1001 (the one being disputed) is also rented by Jim Abell and Gale Farler since 2008 and has a shop on it. This shop has been used as a repair shop since it was rented by Vincent Vazza in 1981 with Jim Abell as the mechanic, and continues in the same capacity since being rented by Jim Abell in 2008.

Over the past 40 years many agricultural uses have been associated with the 6 acres Tax Lot 1000. We have raised bees many of those years, as well as corn and watermelon crops raised on the six acres. Currently it is being rented by Nate Barak to raise corn for a Pioneer test plot.

Gail Farler has worked off and on for Vazza Farms over the past 25 years. She helps us raise honeybees. Jim Abell in the early years did both bee work and maintenance, but since 2000 concentrates on maintenance, equipment build, modify and repair for us as well as others.

The specialized equipment mentioned includes Forklift trailers for off road work, syrup systems for feeding bees (both mobile and stationary), truck bed modifications and some built from scratch, truck maintenance...heavy, medium and light weight and any modifications necessary to accommodate apiary work. These jobs are done for Vazza Farms as well as other apiaries, farms and other individuals. Jim Abell does outside work, both agricultural and automotive. We have always done outside work beginning in the 80's for our apiary as well as other apiaries, farms and individuals.

The beekeeping operation was moved to 77225 Colonel Jordan Road in 2001 after completion of a new facility. Our maintenance on machinery has continued at the Cabana Location along with other additional repair work.

What we would encourage is that we can be allowed to continue our work there as it has been since 1981.

Thank you so much for working on this.

Vince Vazza and Jan Lohman

MAY 3 1 2022

UMATILLA COUNTY PLANNING DEPARTMENT

SECRETARY OF STATE REGISTRY INFORMATION



Business Name Search

New Search	Printer Friendly Business		Entity Data	05-31-2022 14:01		
Registry Nbr	Entity Type	<u>Entity</u> <u>Status</u>	<u>Jurisdiction</u>	Registry Date	Next Renewal Date	Renewal Due?
098606-85	DBC	ACT	OREGON	12-15-1987	12-15-2022	
Entity Name	VAZZA FA	RMS, INC	with the second		10	40
Foreign Name						

		sociated Names
Type	PPB PRINCIPAL PLACE OF BUSINESS	
Addr 1	77225 COLONEL JORDAN RD	
Addr 2		
CSZ	HERMISTON OR 97838	Country UNITED STATES OF AMERICA
7.		
ease cuc	k <u>here</u> for general information about reg	gistered agents and service of process.
Type	AGT REGISTERED AGENT	Start Date 2021 Resign Date
Name	JANICE H LOHMAN	
Addr 1	77225 COLONEL JORDAN RD	
Addr 2	V-220 CODOTALD VORBANIA	
CSZ	HERMISTON OR 97838	Country UNITED STATES OF AMERICA
		GIVINDS OF THINDREET
Туре	MAL MAILING ADDRESS	
Addr 1	77225 COLONEL JORDAN RD	·
Addr 2		
CSZ	HERMISTON OR 97838	Country UNITED STATES OF AMERICA
Туре	PRE PRESIDENT	Resign Date
Name	VINCENT C VAZZA	
Addr 1	77225 COLONEL JORDAN RD	
Addr 2		10.
	HERMISTON OR 97838	Country UNITED STATES OF AMERICA
CSZ		
	In a law a	
Туре	SEC SECRETARY	Resign Date
	SEC SECRETARY JANICE H LOHMAN 77225 COLONEL JORDAN RD	Resign Date

CSZ	HERMISTON	OR	97838	Country	UNITED STATES OF AMERICA
-----	-----------	----	-------	---------	--------------------------

New Search Printer Friendly Name History

Business Entity Name		Name Status	Start Date	End Date
VAZZA FARMS, INC.	EN	CUR	03-19-2008	
V. VAZZA FARMS, INC.	EN	PRE	12-15-1987	03-19-2008

Please <u>read</u> before ordering <u>Copies</u>.

New Search Printer Friendly Summary History

Image Available	Acti o n	Transaction Date	Effective Date	<u>Status</u>	Name/Agent Change	Dissolved By
	AMENDED ANNUAL REPORT	11-19-2021		FI	Agent	
	AMENDED ANNUAL REPORT	12-10-2020		FI	Agent	
	AMENDED ANNUAL REPORT	11-06-2019		FI	Agent	
	AMENDED ANNUAL REPORT	11-11-2018		FI		
0	AMENDED ANNUAL REPORT	12-16-2017		FI		
(AMENDED ANNUAL REPORT	11-23-2016		FI		
	AMENDED ANNUAL REPORT	11-13-2015		FI		
	AMENDED ANNUAL REPORT	11-20-2014		FI		
	AMENDED ANNUAL REPORT	11-13-2013		FI		
	ANNUAL REPORT PAYMENT	11-15-2012		SYS		
	ANNUAL REPORT PAYMENT	11-17-2011		SYS		
	ANNUAL REPORT PAYMENT	11-16-2010		SYS		
	ANNUAL REPORT PAYMENT	11-17-2009		SYS		
	ANNUAL REPORT PAYMENT	11-06-2008		SYS		
	ARTICLES OF AMENDMENT	03-19-2008		FI	Name	
	ANNUAL REPORT PAYMENT	11-16-2007		SYS		
	ANNUAL REPORT PAYMENT	11-16-2006		SYS		
	ANNUAL REPORT	11-18-2005		SYS		

PAYMENT			
ANNUAL REPORT PAYMENT	11-09-2004	SYS	
ANNUAL REPORT PAYMENT	11-06-2003	SYS	
ANNUAL REPORT PAYMENT	11-13-2002	SYS	
ANNUAL REPORT PAYMENT	11-26-2001	SYS	
STRAIGHT RENEWAL	12-04-2000	FI	
CHANGED RENEWAL	12-30-1999	FI	
STRAIGHT RENEWAL	12-13-1999	FI	
STRAIGHT RENEWAL	12-02-1998	FI	
STRAIGHT RENEWAL	11-03-1997	FI	
CHANGED RENEWAL	11-03-1997	FI	
STRAIGHT RENEWAL	12-06-1996	FI	
CHANGED RENEWAL	12-06-1996	FI	
STRAIGHT RENEWAL	11-28-1995	FI	
STRAIGHT RENEWAL	11-28-1994	FI	
STRAIGHT RENEWAL	11-19-1993	FI	
STRAIGHT RENEWAL	11-05-1992	FI	
AMENDED RENEWAL	11-21-1991	FI	
STRAIGHT RENEWAL	11-09-1990	FI	
STRAIGHT RENEWAL	12-11-1989	FI	
AMENDED RENEWAL	12-01-1988	FI	
NEW FILING	12-15-1987	FI	

About Us | Announcements | Laws & Rules | Feedback Policy | SOS Home | Oregon Blue Book | Oregon.gov

For comments or suggestions regarding the operation of this site, please contact : corporation.division@sos.oregon.gov

© 2022 Oregon Secretary of State. All Rights Reserved.



STATE OF OREGON DEPARTMENT OF COMMERCE BUILDING CODES DIVISION

NAME JOHN HALLADAY Address At 3 Rex 3501 Heron L.	2,1
Directions to Site Diagrand - (1) 4/ m - Low Colombian Ad- Ad 1000 F.	
Phone # 567-5797 Use of Building Farm Storage	_
Zoning Authorization RR-4	-
I am the owner/or lessee of the above noted structure to be erected, located on Tax	
Lot 1001, Township 000, Range 000, Section 000, and do hereby declare said structure is an agriculture building as defined in Section 402, State Structural Specialty Code and Fire and Life Safety Code, and is exempt from the State Structural Specialty Code and Fire and Life Safety Code. Plans will not be required to be submitted and a Building Permit will not be required. Electrical, plumbing, mechanical, elevator, and boiler permits are required. (Reference ORS 456.758)	8
I further declare that said building is not:	2
a. A dwelling. b. A structure used for a purpose other than growing plants in which persons perform more than 144 man-hours of labor a week. c. A structure regulated by the State Fire Marshall pursuant to ORS Chapter 476. d. A place used by the public. e. The located in a designated Flood Zone.	TY HOM
I further declare that prior to any change in use of said structure that would remove satisfication the exemption, a Building Permit will be obtained and the structure will be made to conform to all requirements of the State Structural Specialty Code and Fire and Life Safety Code as required for the new use.	id
STATE OF OREGON	
County of Uma	
I, $TohNRHALLADAY$, do hereby swear and affirm under the penalty of perjury that the above statement is true and correct.	
Date 3-12-82 Signature of Applicant of R Hacladay	
Subscribe and sworn to before me on this 2 day of March, 1982.	
Pardleton Charlene White	
BCD District Office Notary Public of State of Oregon	
My Commission Expires $8-18-85$	
Office Manager Date	
Construction Inspector Date	
CONSTITUTE TO THE POOL OF THE	
CC: Applicant Salem Local Zoning	

2/81

Name John Asilane	
of the	_1/4
Panca Township	
Range 29, EWM; Sheet No. 5N2937, Tax Lot 10	0/.

The Umatilla County Zoning Ordinance does not require a zoning permit for the following reasons:

Farm Use

"1.040 Exemptions: In farm use zones F-1, F-2, and F-5 agriculture, grazing, horticulture and other commercial farm uses allowed in those zones shall be exempt from the provisions of this ordinance. This exemption includes farm buildings such as barns, sheds and silos, but does not include a principal dwelling unit of an owner or tenant farmer, nor farm employee

- B. 100 square feet or less
- C. Remodel or alteration
- D. Other

I state that my proposed building meets these requirements for an exemption from the ordinance.

DATE John R. Halladay

OWNER

Coning Administrator

STATE OF OREGON DEPARTMENT OF COMMERCE BUILDING CODES DIVISION

NAME John Halladay Add	dress Rt. 3 Box 3501 Horm
Directions to Site	- 11 A . H 042 6 7/ . T/ TI C
Phone #Use of Building	y How Land
Zoning Authorization	RR-4
I am the owner/or lessee of the above noted str	ructure to be erected, located on Tax
Lot 00 , Township 5 N , Range 29 , Section is an agriculture building as defined in Section and Fire and Life Safety Code, and is exempt from the safety Code. Plans will not Permit will not be required. Electrical, plumb permits are required. (Reference ORS 456.758)	on 402, State Structural Specialty Code com the State Structural Specialty Code be required to be submitted and a Building
I further declare that said building is not:	
perform more than 144 man-hours of	Fire Marshall pursuant to ORS Chapter 476.
I further declare that prior to any change in ustructure from the exemption, a Building Permit be made to conform to all requirements of the Sand Life Safety Code as required for the new us	will be obtained and the structure will State Structural Specialty Code and Fire
STATE OF OREGON	MAY 18'82
County of The Tilla	UMATILLA COUNTY
I,	, do hereby swear and affirm under the
DateSignature of App	olicant / / /
Subscribe and sworn to before me on this	day of, 19
= Weter	Sugar A Dortheria
BCD District Office	Notary Public of State of Oregon
17 1000000 177-93	My Commission Expires
Office Manager Date	ny doministra mpiras
2-172	
Construction Inspector Date	
CC: Applicant	
Salem	
Local Zoning	2 4 4

53

Name Footh Hallade	Logol D.	
of the NW	1/4 of Sont	escription: 52 1/4
Range 20	Figure Cl. Section 32	rscription: 55 1/4 Township 5W,
	Enn; Sheet No.	1432, Tax Lot 1001

The Umatilla County Zoning Ordinance does not require a zoning * permit for the following reasons:

A. Farm Use

"1.040 Exemptions: In farm use zones F-1, F-2, and F-5 agriculture, grazing, horticulture and other commercial farm uses allowed in those zones shall be exempt from the provisions of this ordinance. This exemption includes farm buildings such as barns, sheds and silos, but does not include a principal dwelling unit of an owner or tenant farmer, nor farm employee

- B. 100 square feet or less
- C. Remodel or alteration
- D. Other

I state that my proposed building meets these requirements for an exemption from the ordinance.

DATE 17/82

oning Administrator

DRAFT MINUTES

UMATILLA COUNTY DEVELOPMENT CODE TEXT AMENDMENT #T-090-22

The County is proposing a Post Acknowledgment Plan Amendment to amend the text of the Umatilla County Development Code Chapter 152 to conform to State Statues and Oregon Administrative Rules guiding uses permitted on farm land zoned Exclusive Farm Use and mixed farm and forest lands zoned Grazing/ Farm in Umatilla County.

UMATILLA COUNTY PLANNING COMMISSION HEARING May 26, 2022

DRAFT MINUTES UMATILLA COUNTY PLANNING COMMISSION Meeting of Thursday, May 26, 2022, 6:30pm

Umatilla County Justice Center, Media Room, 4700 NW Pioneer Place, Pendleton, OR

COMMISSIONERS

PRESENT: Suni Danforth, Chair, Don Wysocki, Vice Chair, Sam Tucker, Cindy Timmons,

John Standley & Emery Gentry

ABSENT: Tammie Williams, Tami Green & Jodi Hinsley

STAFF: Bob Waldher, Planning Director; Carol Johnson, Senior Planner, Megan

Davchevski, Planner/ Transit Coordinator; & Tierney Cimmiyotti,

Administrative Assistant

NOTE: THE FOLLOWING IS A SUMMARY OF THE MEETING. RECORDING IS AVAILABLE AT THE PLANNING OFFICE

CALL TO ORDER

Chair Danforth called the meeting to order at 6:30pm and read the Opening Statement.

NEW HEARING

UMATILLA COUNTY DEVELOPMENT CODE TEXT AMENDMENT #T-090-22. The County is proposing a Post Acknowledgment Plan Amendment (PAPA) to amend the text of the Umatilla County Development Code (UCDC) Chapter 152 to conform to State Statues and Oregon Administrative Rules (OAR) guiding uses permitted on farm land zoned Exclusive Farm Use (EFU) and mixed farm and forest lands zoned Grazing/ Farm (GF) in Umatilla County.

UCDC Section 152.751 requires that an amendment to the text of the UCDC comply with provisions of the Umatilla County Comprehensive Plan, the Oregon Transportation Planning Rule, OAR Chapter 660, division 12 and the Umatilla County Transportation Plan. Statewide Planning Goals 1, 2, 3 & 4 also apply.

The Planning Commission will make a recommendation to the Board of County Commissioners (BCC). A public hearing before the BCC is scheduled for Tuesday, July 19, 2022, 9am at the Umatilla County Courthouse, Room 130.

Chair Danforth called for any abstentions, bias, conflicts of interest, declarations of ex-parte contact or objections to jurisdiction. There were none. She called for the Staff Report.

STAFF REPORT

Carol Johnson, Senior Planner, presented the Staff Report. Mrs. Johnson stated that the purpose of today's hearing is to consider a PAPA to amend the text of the UCDC. She explained that the amendments are necessary due to several years of legislative changes and to incorporate OAR Chapter 660, Divisions 6 and 33 for uses affecting lands zoned EFU & GF. Some of the

proposed changes result in the grouping or reorganizing of similar uses, and some uses (such as those involving construction of structures) would be approved after the review and issuance of a counter permit. Additionally, some uses were relocated into the Land Use Decision (LUD) or Conditional Use (CUP) sections and will now include a public notice process.

Mrs. Johnson pointed out that the Commissioner's Packets include the Staff Memo, Draft Findings of Fact and Conclusions of Law (Findings), a presentation with information for the proposed changes and a copy of the code changes inserted into the code sections for the amendment. Subsequently, two emailed comments were received; one from the Oregon Department of Transportation (ODOT) and one from the Umatilla County Road Department. Both comments expressed satisfaction with the amendment proposal.

Mrs. Johnson directed the Planning Commission to the Findings on page 7 of the Commissioners packet to make a correction. She explained that Policy 8 contains language copied from the recent Planning Commission hearing consisting of a reference to 'youth camps'. Instead, this Finding should read, "The County finds Agriculture policy 8 and finding 8 is met by the proposed text amendment and the effect of upholding the policy with the inclusion of conditional use permit standards."

Mrs. Johnson directed the Planning Commission to page 178 of the Commissioner's Packet and explained that one of the proposed amendments captures the Planning Department's current practice to record a covenant stating that an approved Temporary Hardship Residence must be removed once the person who qualified for the hardship is no longer present or in need of care. She further explained that Temporary Hardship Residences have become a problem when it comes time for removal, as many of these approvals do not seem to go away. Once the justification for the hardship no longer exists and the property owner is asked to remove the temporary dwelling, they may introduce a new hardship request with hopes to keep the hardship dwelling and perpetuate the use. She added that, some of these new hardship requests are legitimate while some are not. Other property owners may try to justify an existing Temporary Hardship Dwelling for a different need, such as a second Farm Related Dwelling, regardless of whether or not they work fulltime operating a commercial farm or have a need for a fulltime farm worker to reside on the property. Properties with Temporary Hardship Dwellings have been sold to new owners who believe they are purchasing a property with two permanent dwellings. Thus, the recorded covenant is a tool that Planning can use to remind property owners and applicants that the Temporary Hardship Dwelling must be removed. This action also provides a recorded document attached to the property which may be gathered in a title search to inform prospective buyers that one of the dwellings on the property is not permanent and must be removed.

Mrs. Johnson concluded that, UCDC Sections 152.750 - 152.755 govern the local Amendment hearing process, with the first hearing held before the Planning Commission followed by a second hearing before the Board of County Commissioners. This amendment process is

legislative and the Planning Commission's action today is to make a recommendation to the BCC.

Commissioner Standley asked Mrs. Johnson if she feels that the new language is written in a way that allows for Planning Staff to adequately enforce the standards. Mrs. Johnson stated that the criterion comes from the State of Oregon's Administrative Rules. She added that the Planning Commission has some latitude to be slightly more restrictive on certain things. She used the example of the recorded covenant the County has implemented as part of the process of approving requests for Caretaker Dwellings and Temporary Hardship Dwellings, but is not required under the State's standards. It's an additional tool the County uses to help to make potential property purchasers aware that the second dwelling on the property must be removed.

Chair Danforth asked if it would be possible for a buyer to purchase a property that already has a Temporary Hardship Dwelling in place, and then continue the use of the second dwelling on the property under a new qualifying CUP approval for a Temporary Hardship Dwelling. Mrs. Johnson stated that Planning Staff has approved such applications when the applicant demonstrates that they meet the standards for approval and are able to justify the request. Discussion continued about the Hardship Dwelling approval and renewal processes.

Chair Danforth asked if there is any opportunity for the Planning Commission to implement stronger standards or additional criteria as part of this update. Mrs. Johnson stated that standards applied to a CUP can be changed but they cannot lessen the criteria or make fewer restrictive standards than the state has imposed. Chair Danforth asked clarifying questions about existing and proposed code language and the group discussed.

Chair Danforth asked more about what it means for a request to be approved via administrative review. Mrs. Johnson explained that staff processes applications under administrative review by generating a Staff Report demonstrating that the applicant has met the standards for approval. Then, public notices are issued and that starts a timeframe in which the public and other agencies have an opportunity to provide comments or request a public hearing before the Planning Commission on the matter. She added that most applications are handled administratively. Furthermore, applications can be directed to the Planning Commission by staff when the matter is considered controversial or staff is uncertain or uneasy and would like the Planning Commission to provide additional guidance in the decision making. Additionally, certain requests such as Comprehensive Plan, Map and Development Code Amendments, Subdivisions, Replats, Lot of Record Dwellings on High Value Farmland and others are required to go before the Planning Commission.

Chair Danforth asked for more information about new proposed language in a few sections of the Commissioner's Packet. Discussion continued about various language changes, omissions and new language inserted in the code for consideration.

Chair Danforth asked for more information about 152.085(S)(1) (Conditional Uses Permitted; Utilities) on page 144 of the Commissioners Packet. Specifically, she asked for details pertaining to the new inserted language adding restrictions on maximum acreage size for power generating facilities which reads, "[a] power generation facility shall not preclude more than 10 acres from use as a commercial forest operation unless an exception is taken pursuant to OAR 660 division 4." Mrs. Johnson clarified that this rule only applies to forest or mixed farm/forest lands, not EFU land. She agreed that it is a limitation but added that the State of Oregon has imposed this limitation and the County needs to adopt the new language into the UCDC to comply with their standards. Discussion continued about proposed new language in a number of areas of the code.

Chair Danforth pointed out a grammatical correction under 152.710(E)(3)(v) on page 204 of the Commissioner's Packets which states, "[t]he non-farm/ non-resource parcel may not be later be used to rezone...". Mrs. Johnson agreed to remove the additional 'be' from the sentence.

Commissioner Tucker directed the Commissioners to 152.059(K)(7)(a) on page 119 of the Commissioner's Packets which reads in part, "[a] relative farm help dwelling shall be occupied by relatives whose assistance in the management and farm use of the existing commercial farming operation is required by the farm operator." He asked if there is a way for these type of requests to be treated more like a CUP for a Hardship Dwelling so when the need is no longer there, or the dwelling is no longer occupied by a relative, the dwelling must be removed. Mrs. Johnson agreed that it is difficult to apply enforcement to changes in occupation that may occur because there are no restrictions to specify that Relative Farm Help Dwellings must be temporary. As a result, applicants can choose to place a frame built or a manufactured dwelling at the site. She explained that the Planning Commission cannot add additional restrictions to this particular language.

Commissioner Timmons pointed out a grammatical correction under 152.617(I)(E) on page 57 of the Commissioner's Packets which states, "[c]omposing facilities for which a permit has been granted...". Mrs. Johnson agreed to change the word 'composing' to 'composting', as intended.

Chair Danforth closed the hearing for deliberation.

DELIBERATION & DECISION

Commissioner Tucker made a motion to recommend approval of Umatilla County Development Code Text Amendment #T-090-22 to amend the text of the UCDC Chapter 152 to conform to State Statues and Oregon Administrative Rules guiding uses permitted on farm land zoned Exclusive Farm Use and mixed farm and forest lands zoned Grazing/ Farm in Umatilla County, to the Board of County Commissioners. Commissioner Gentry seconded the motion. Motion passed with a vote of 6:0.

A public hearing before the BCC is scheduled for Tuesday, July 19, 2022 at 9am, Room 130 of the Umatilla County Courthouse.

MINUTES

Chair Danforth called for any corrections or additions to the minutes from the April 28, 2022 meeting. There were none. Commissioner Timmons moved to approve the minutes as presented. Commissioner Gentry seconded the motion. Motion carried by consensus.

OTHER BUSINESS

Mr. Waldher stated that he will distribute a copy of the Planning Commission Handbook along with other training materials to the Planning Commissioners. He added that he has reached out to the Oregon Chapter of the American Planning Association (OAPA) to request a recording of the virtual training we participated in last fall.

Mr. Waldher stated that he attended the Oregon Department of Energy's (ODE) public hearing to provide comments pertaining to the Draft Proposed Order for the Nolin Hills Wind Power Project. He added that he attended a driving-tour of the site and concurred that the location is appropriate for the proposed wind and solar energy generation facility. The proposed project will be a large facility located within a site boundary of approximately 48,196 acres of private land primarily zoned exclusive farm use. Mr. Waldher provided comments to ODE to call attention to the fact that the project fails to meet one standard related to land use; the 2 mile residential setback from a wind turbine to a rural residence. Other proposed components include two 230 kilovolt (kV) transmission lines, two substations, an operations and maintenance building, a battery energy storage system, electrical collection system (underground and overhead collector lines), access roads, and up to three meteorological towers.

ADJOURNMENT

Chair Danforth adjourned the meeting at 7:45pm.

Respectfully submitted,

Tierney Cimmiyotti, Administrative Assistant